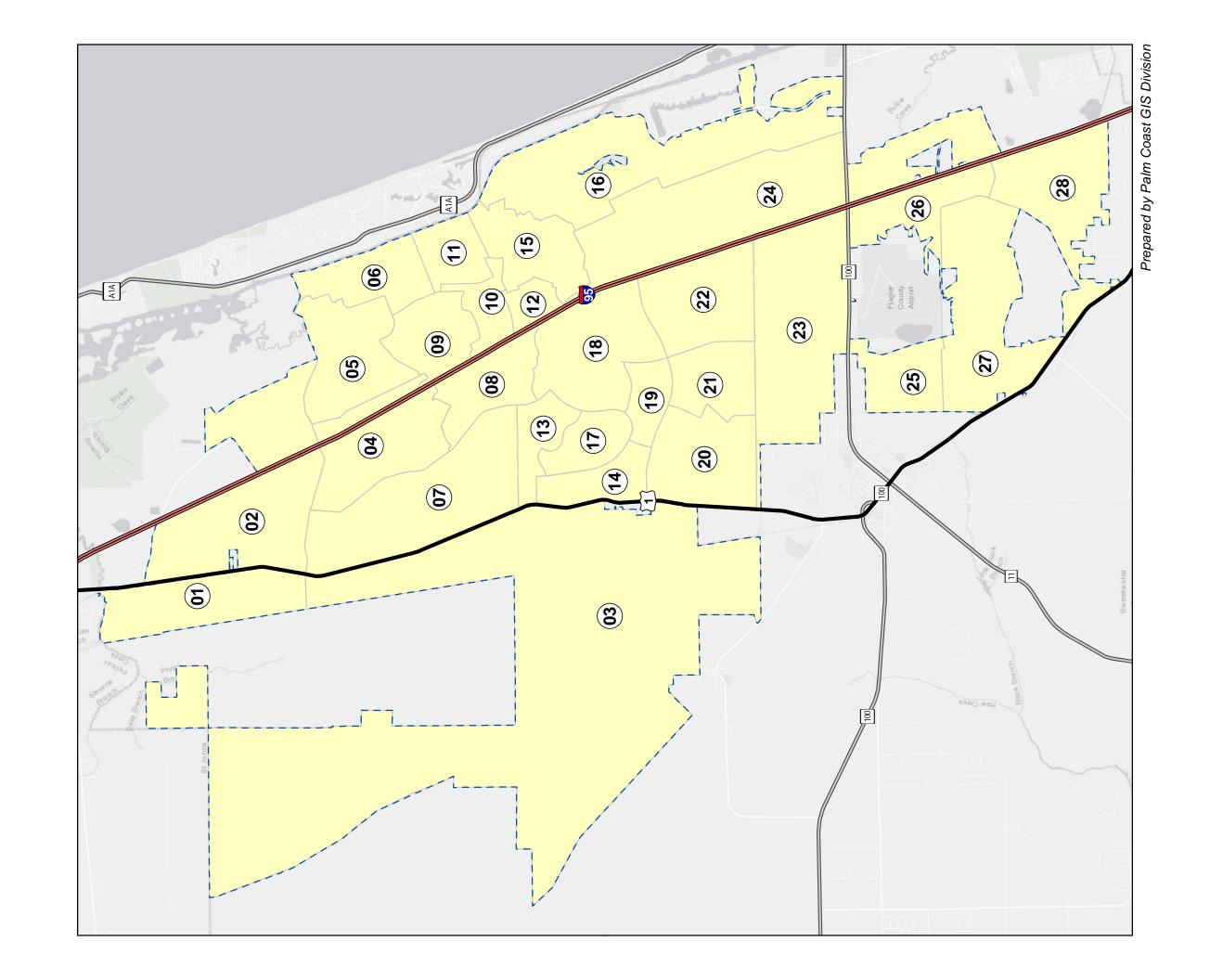
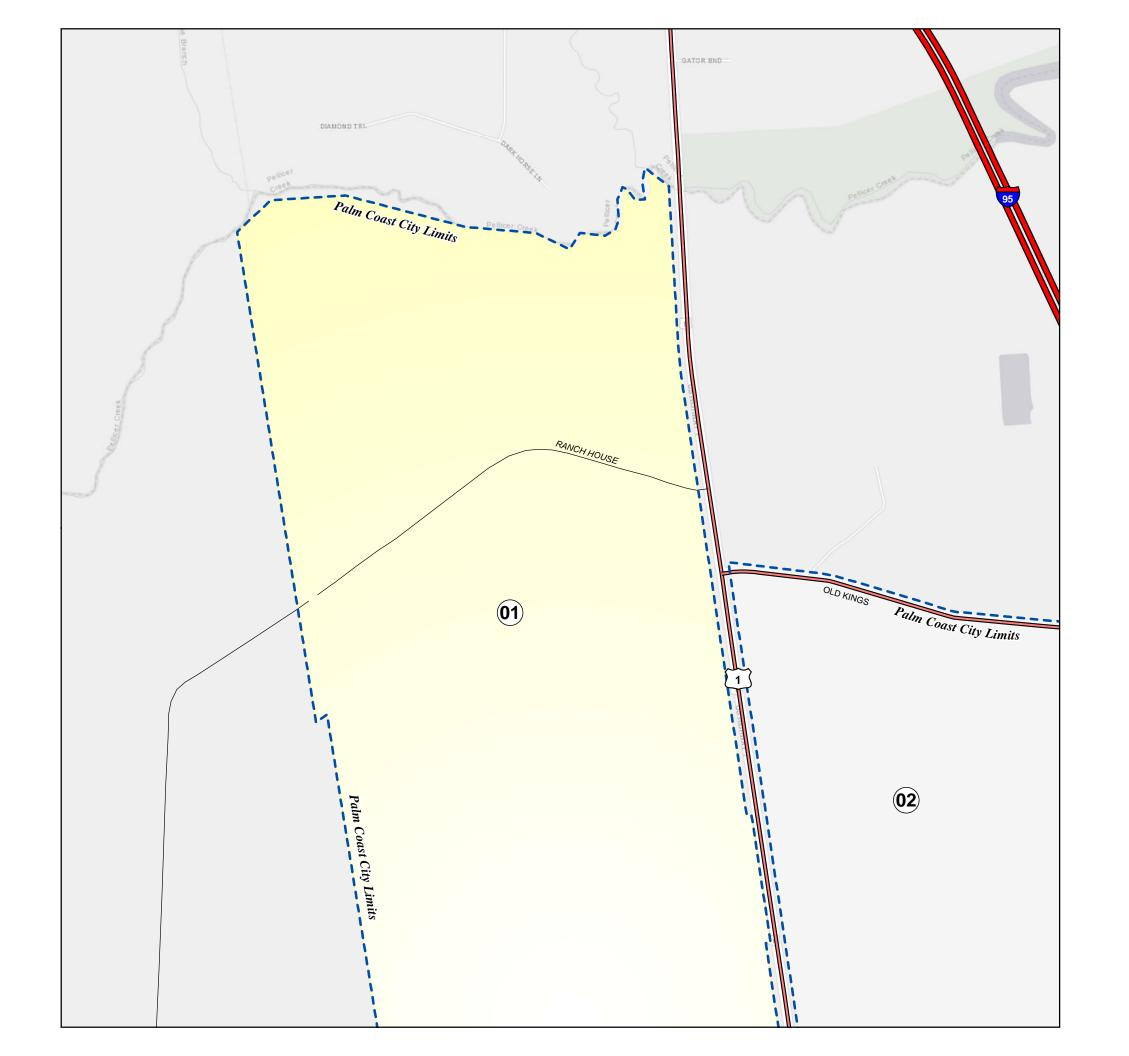
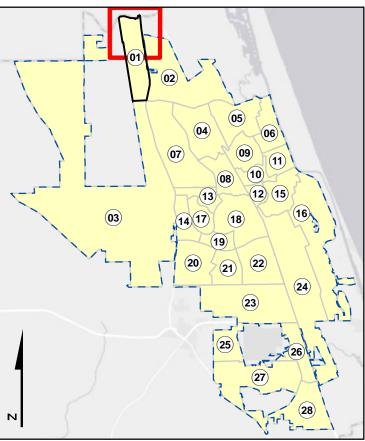
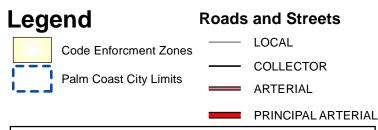

DISASTER RECOVERY MAP BOOK INDEX

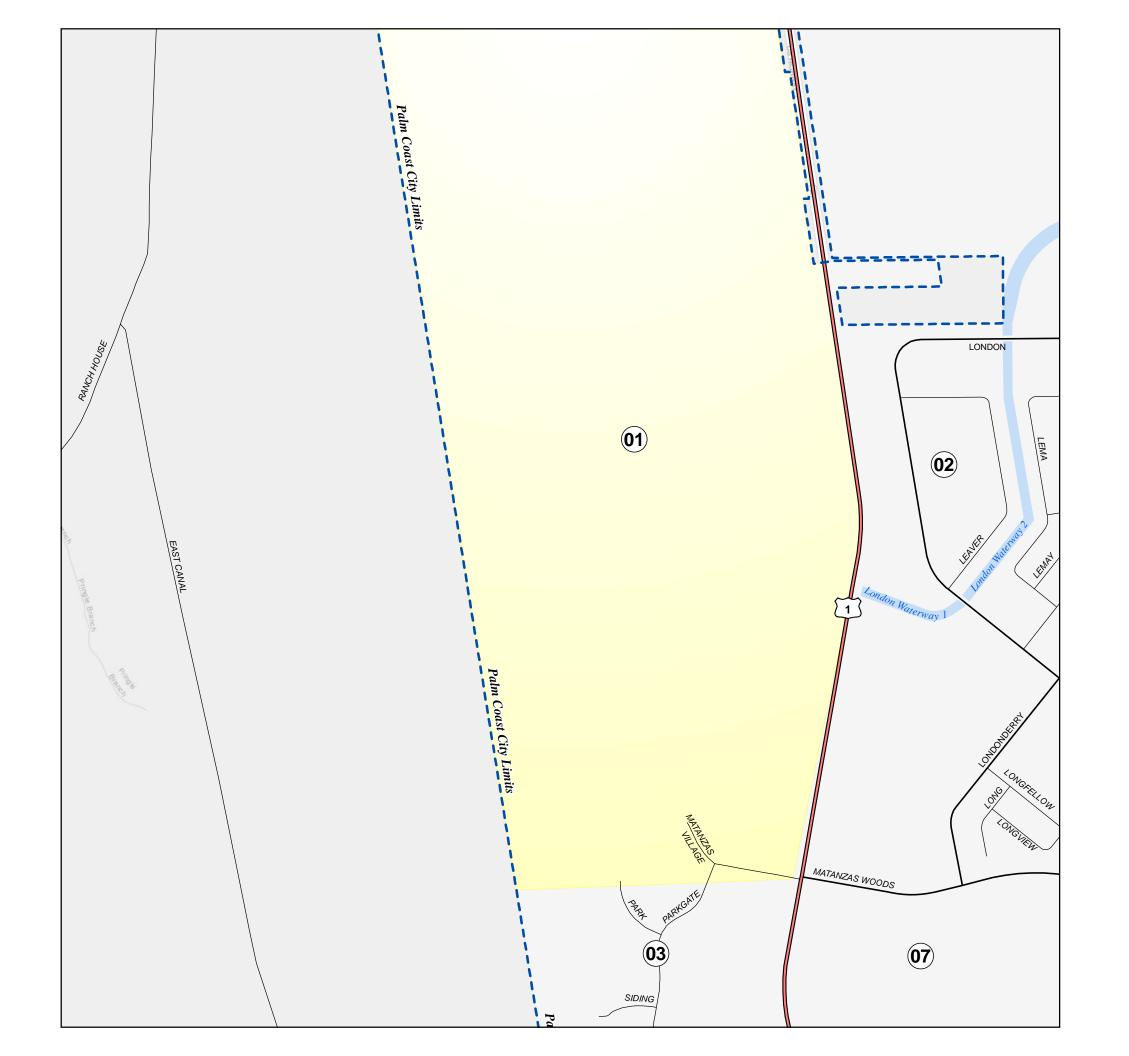


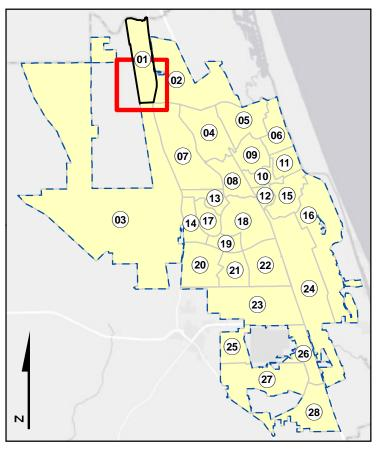




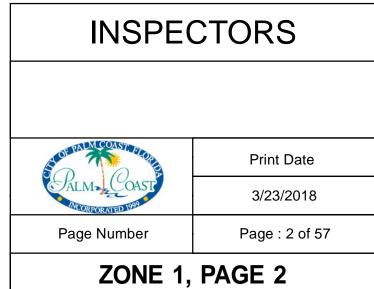


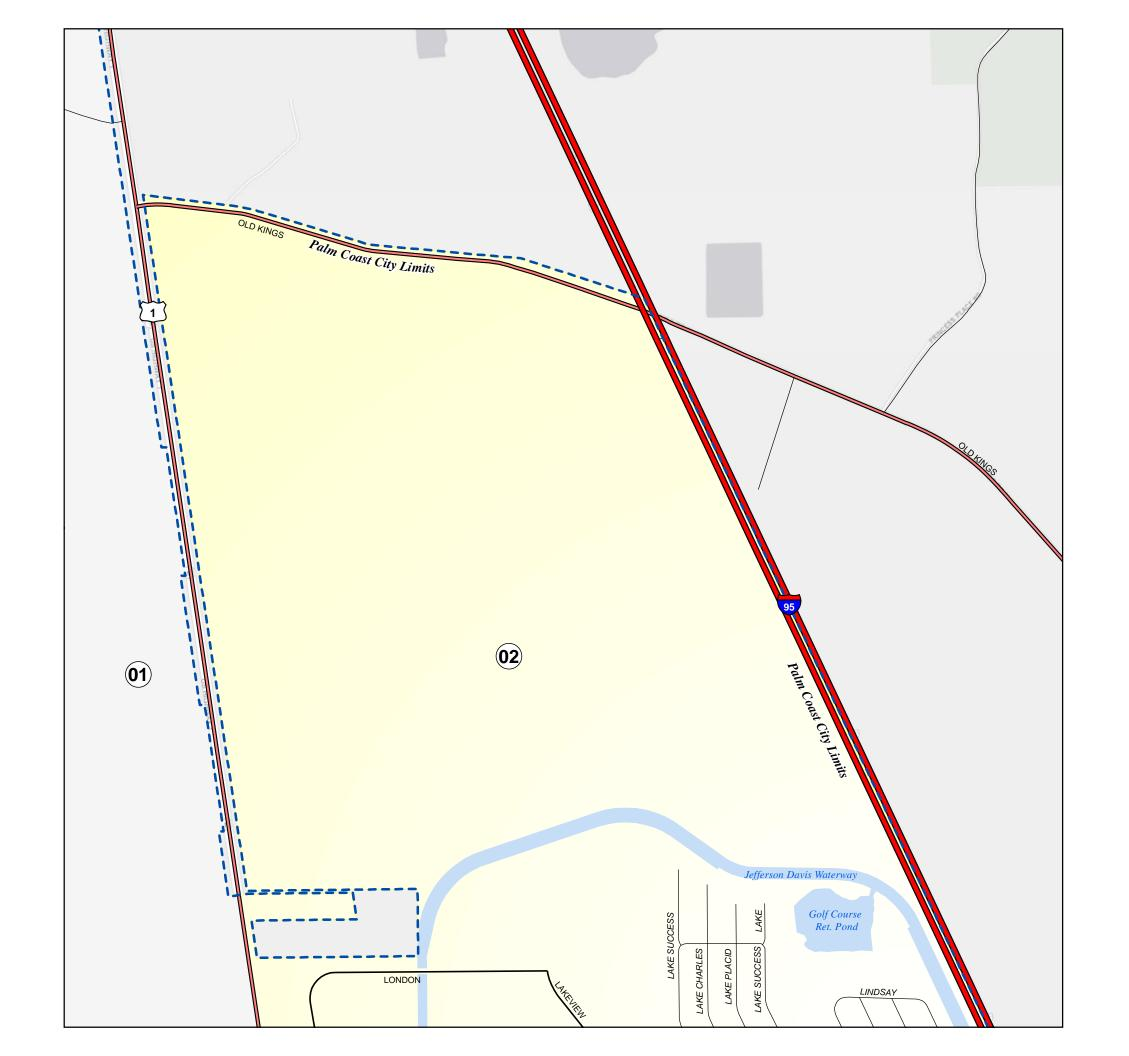


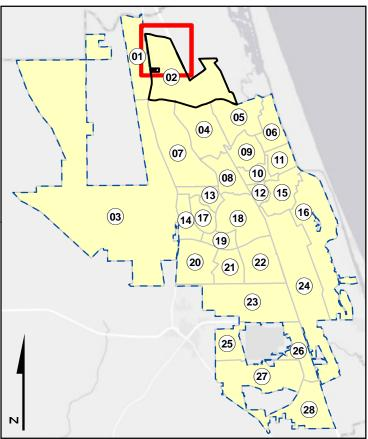








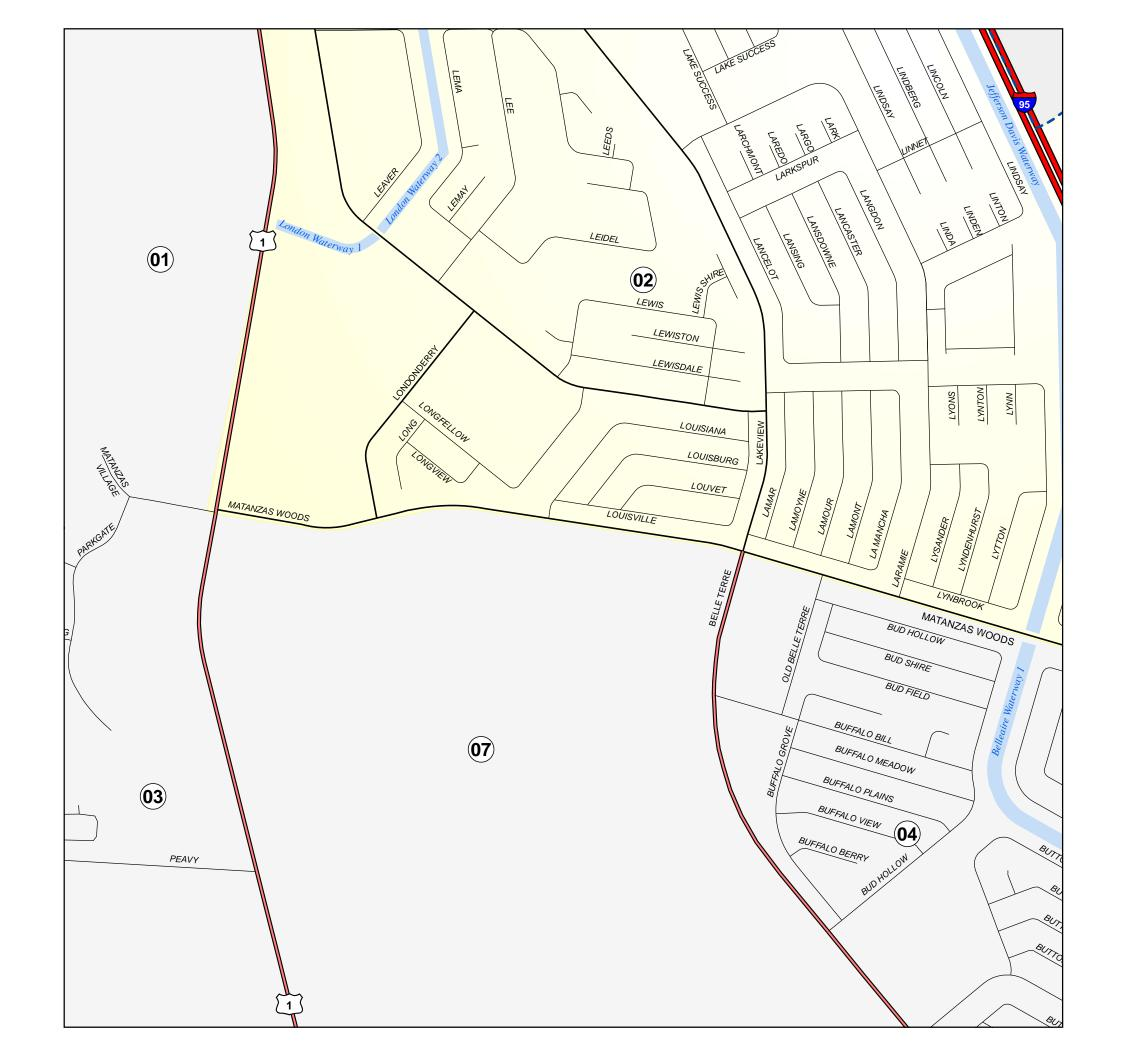


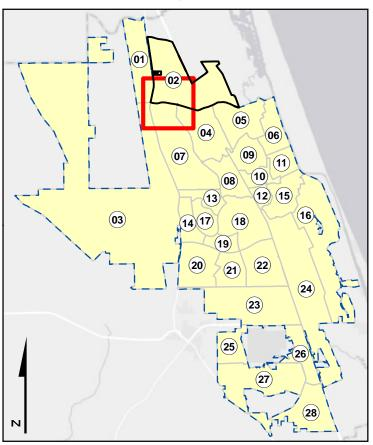




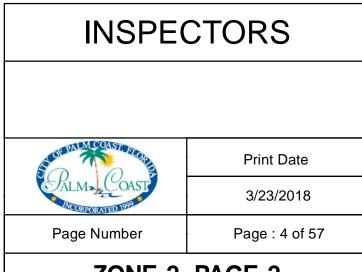
PALM COAST	Print Date
	3/23/2018
Page Number	Page : 3 of 57

ZONE 2, PAGE 1

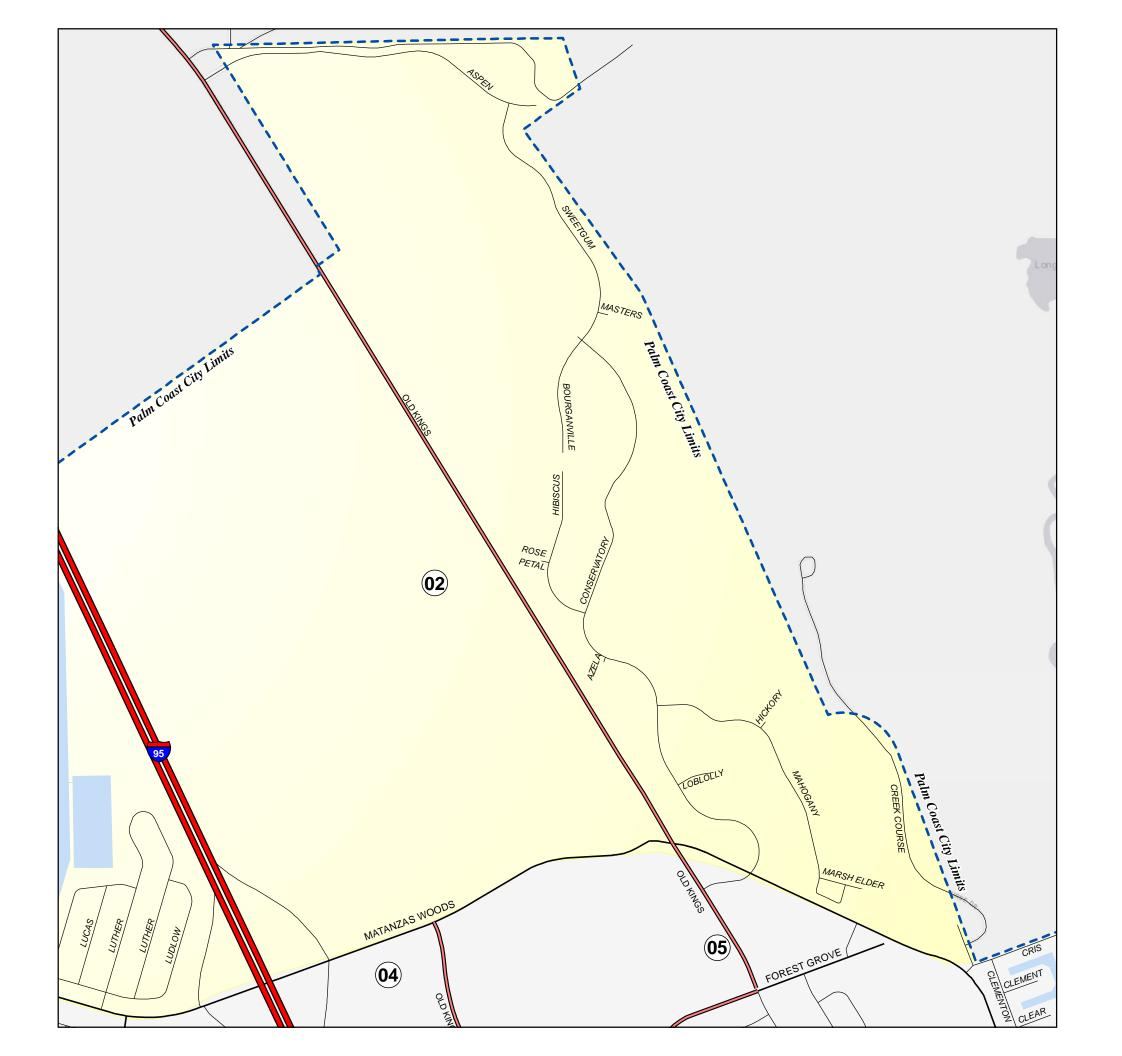


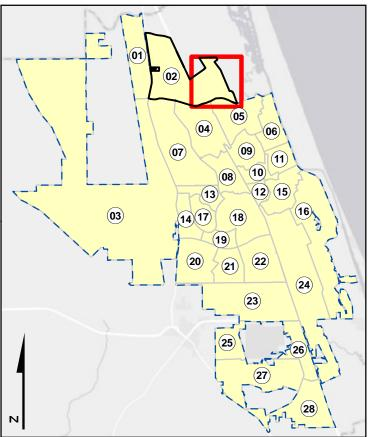




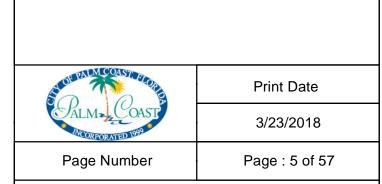


ZONE 2, PAGE 2

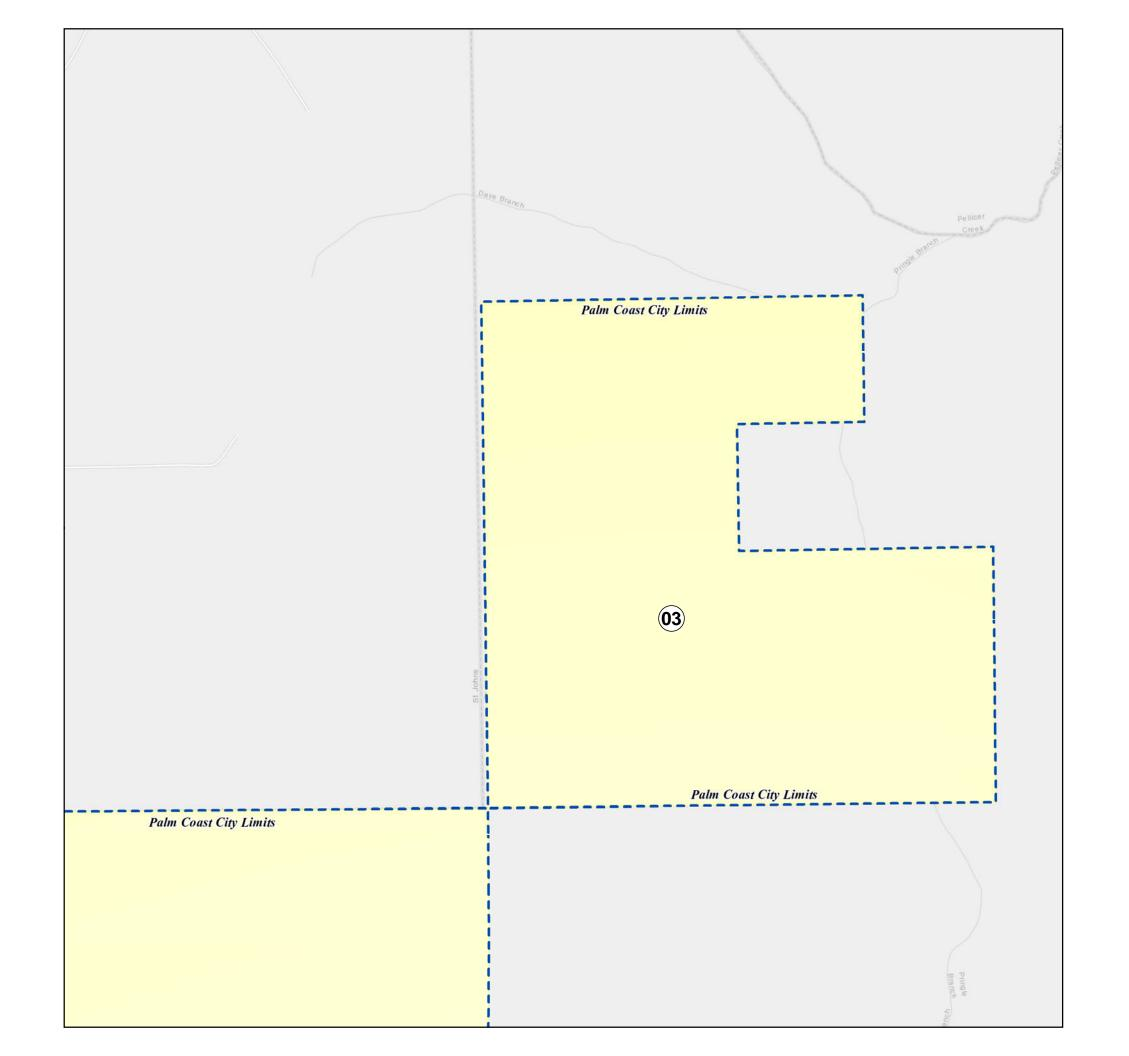


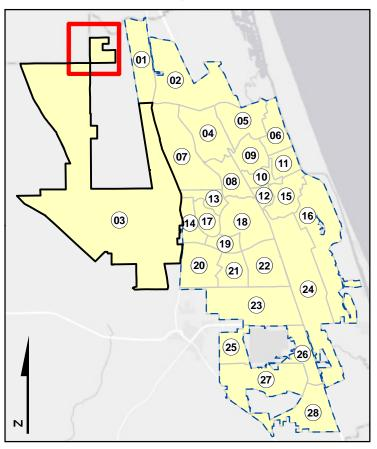




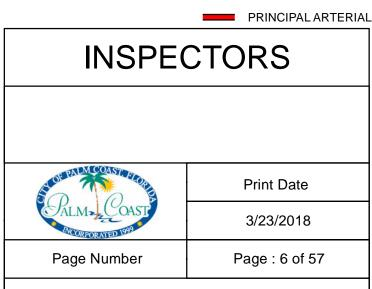


ZONE 2, PAGE 3

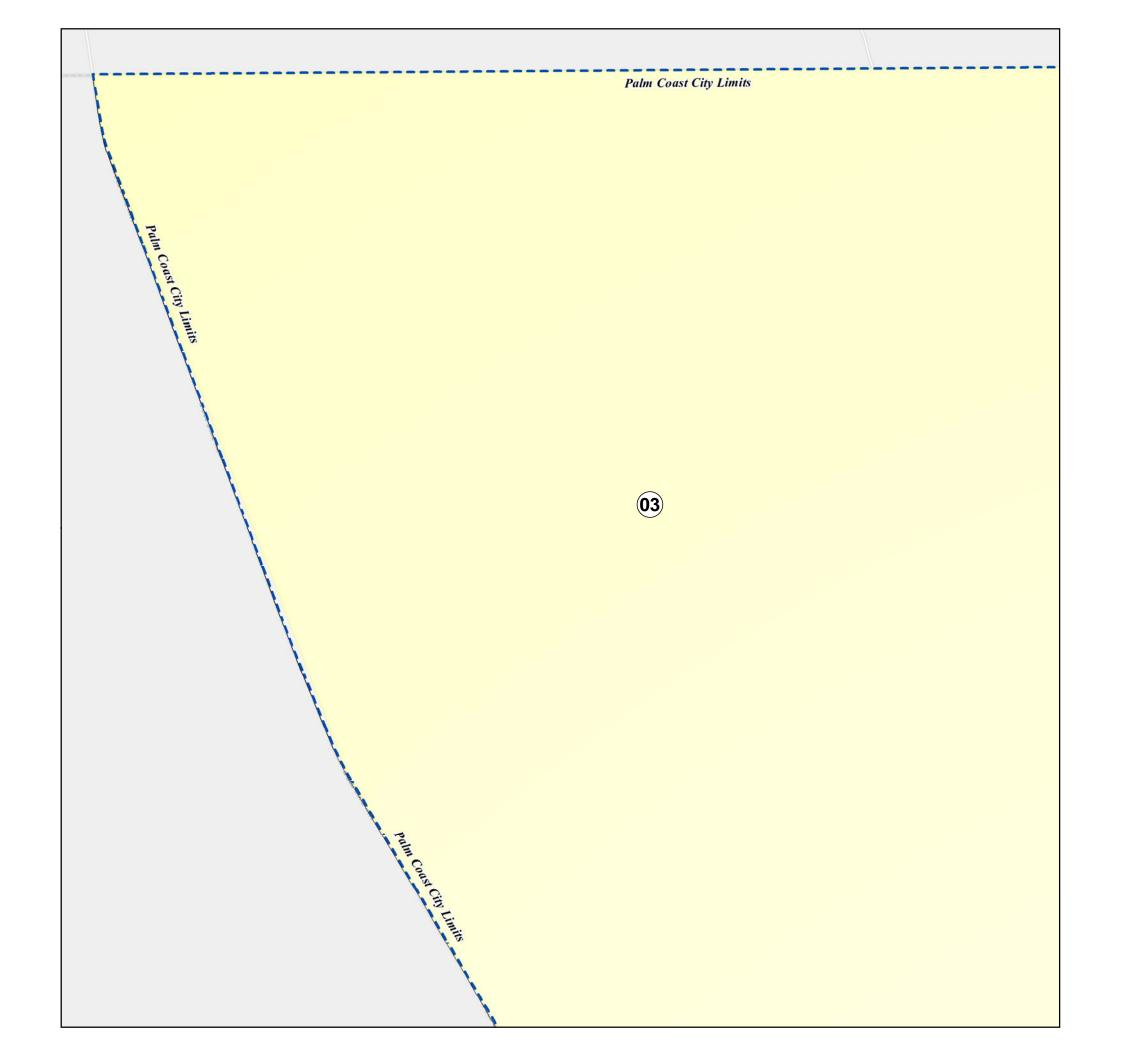


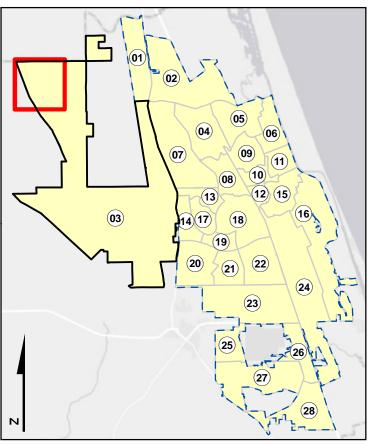


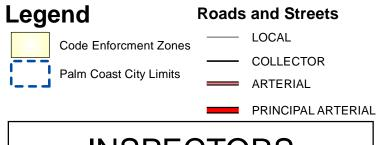


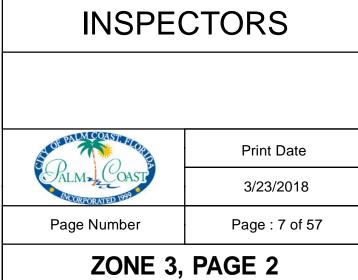


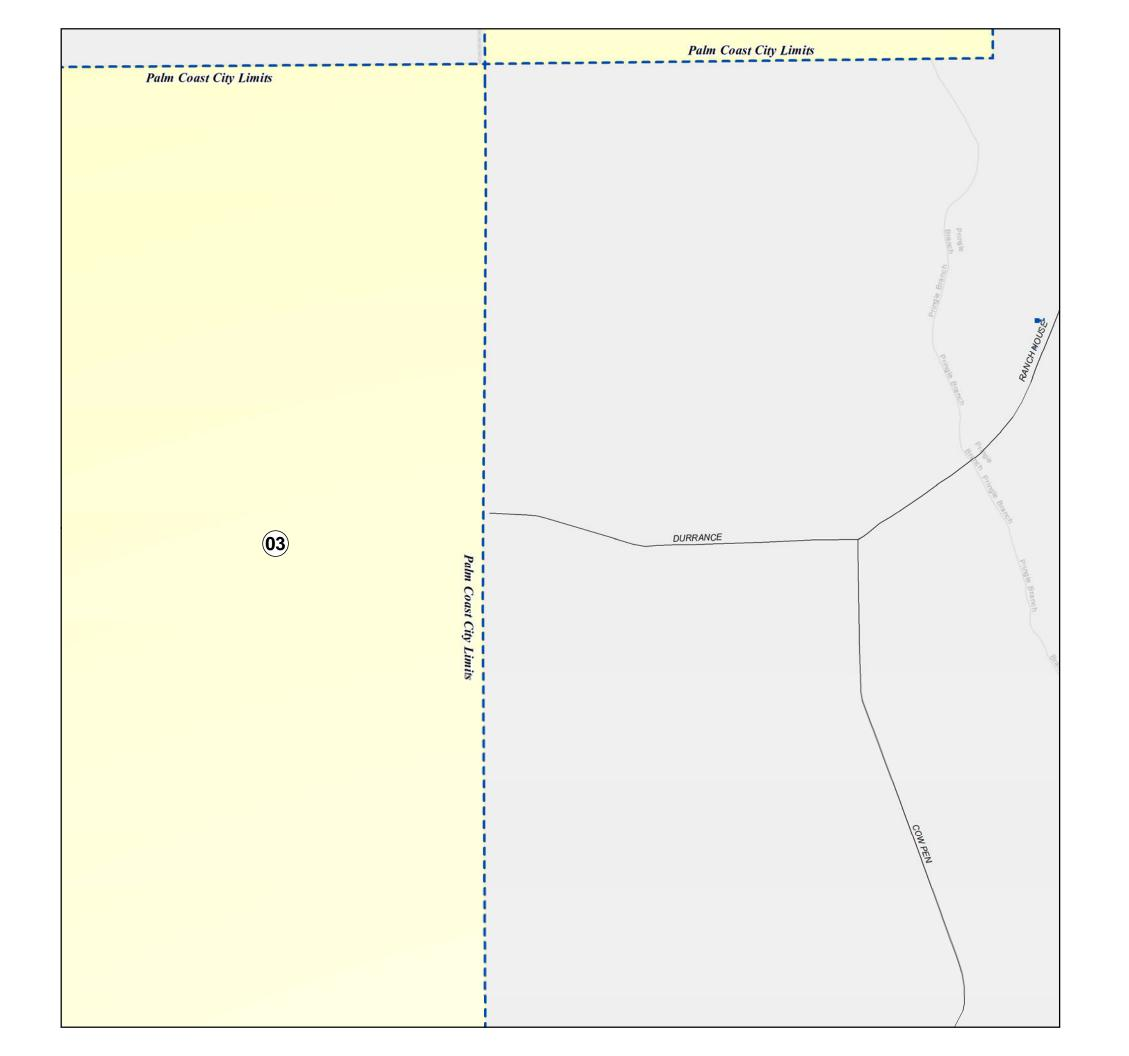
ZONE 3, PAGE 1

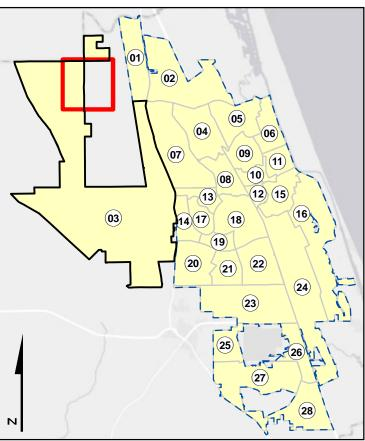


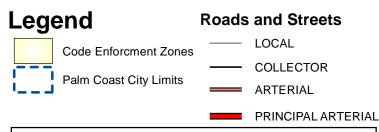


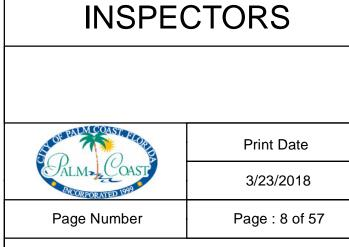




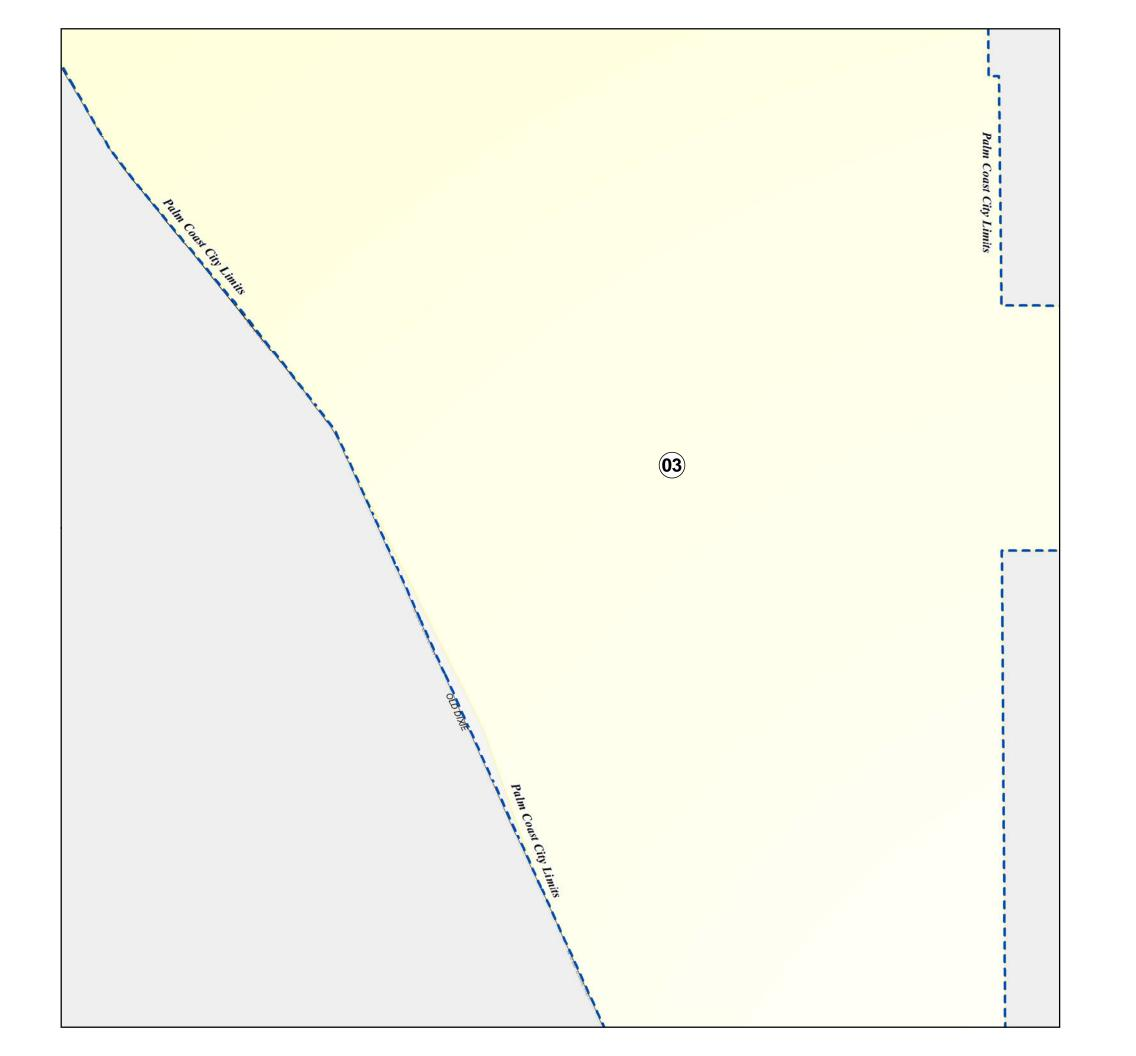


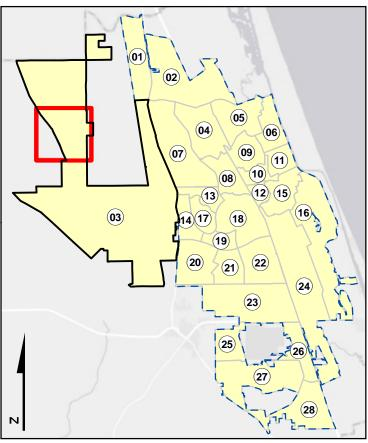




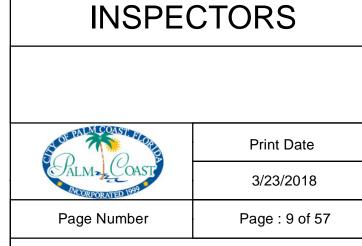


ZONE 3, PAGE 3

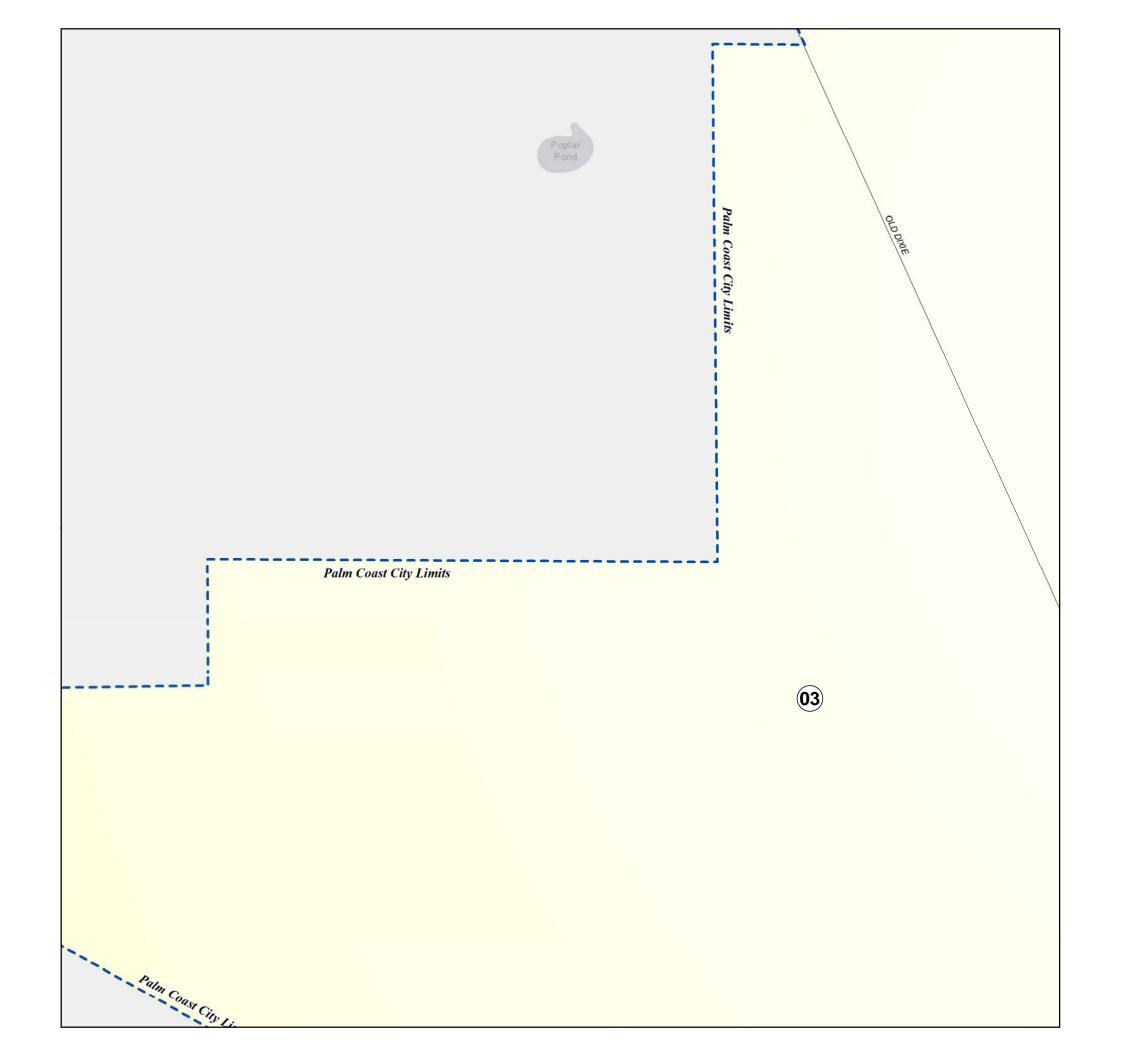


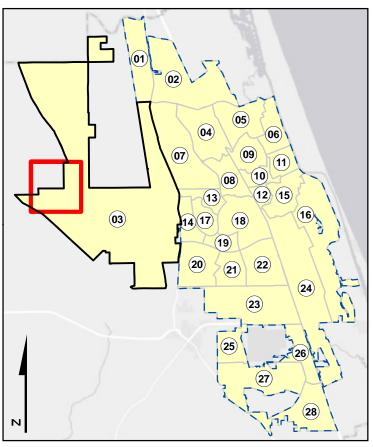




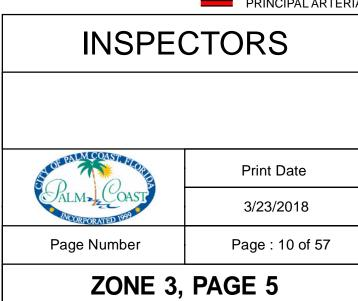


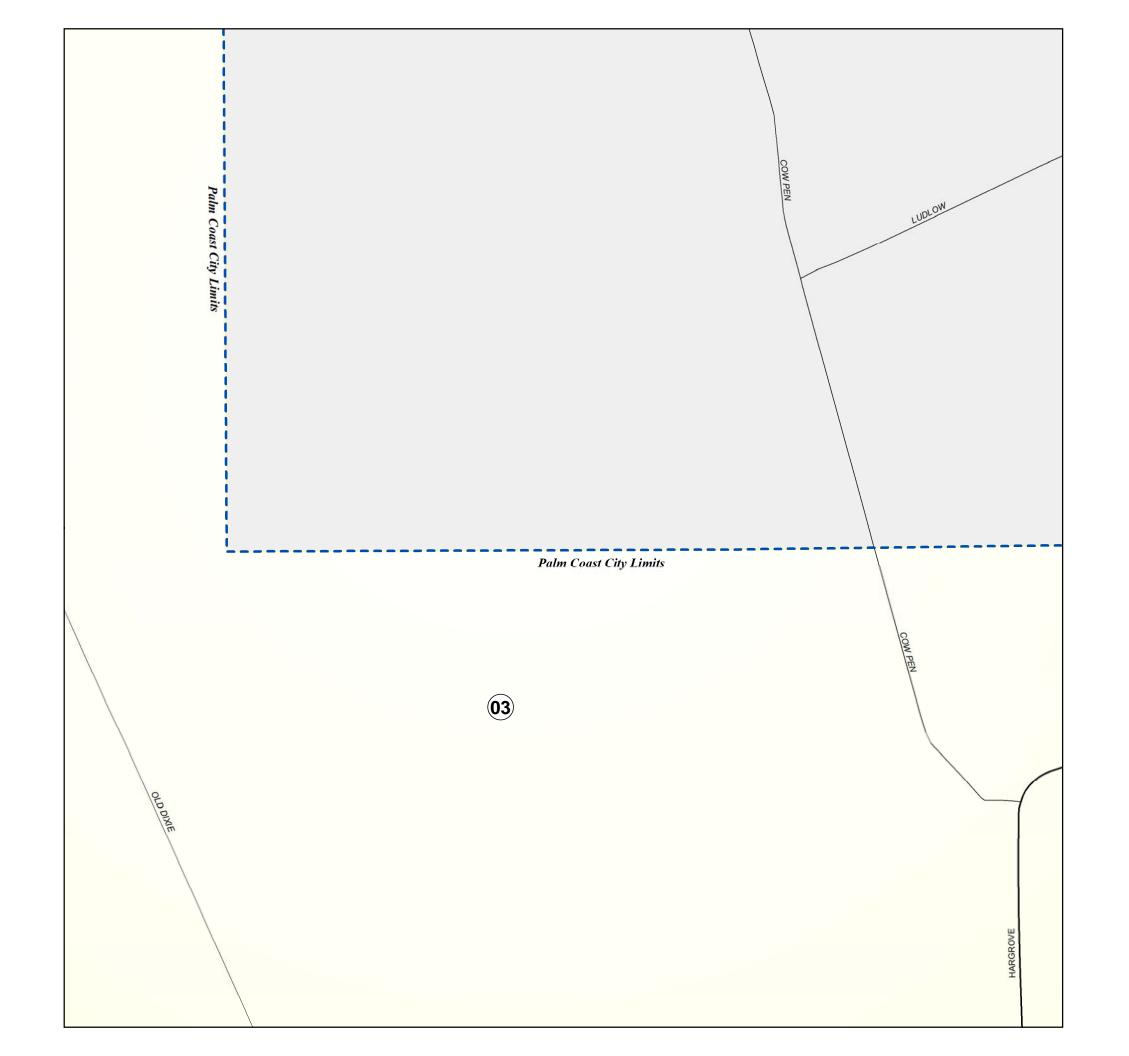
ZONE 3, PAGE 4

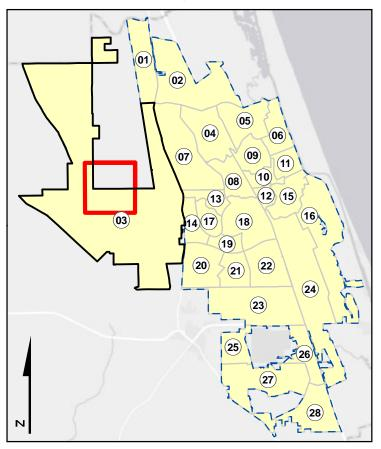




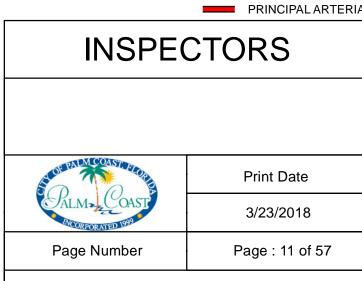




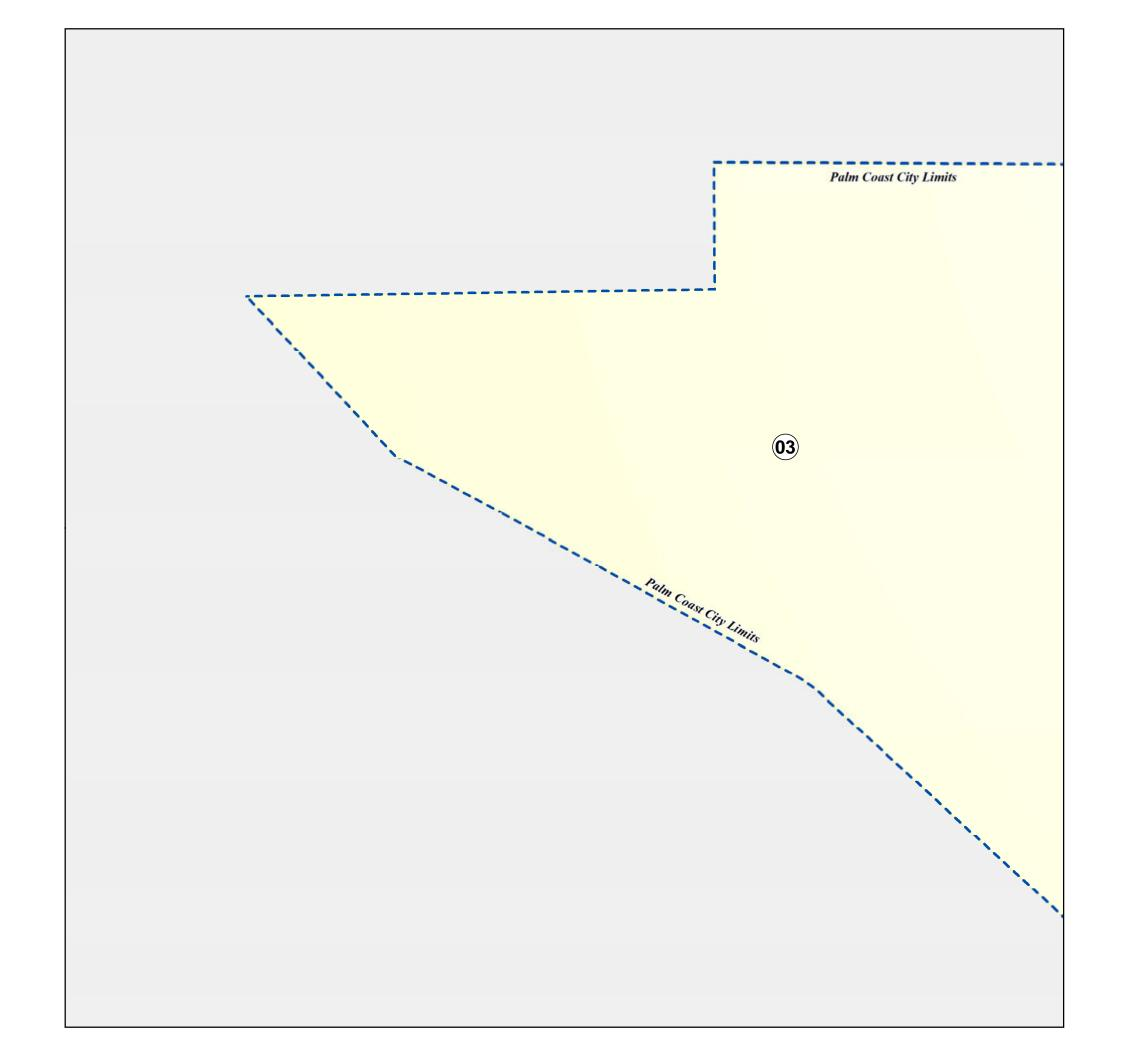


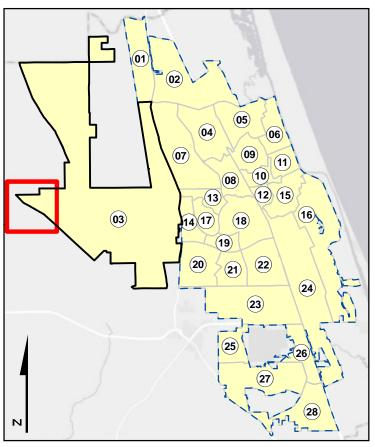




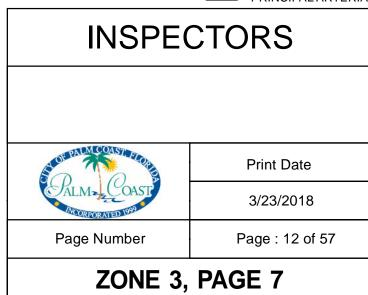


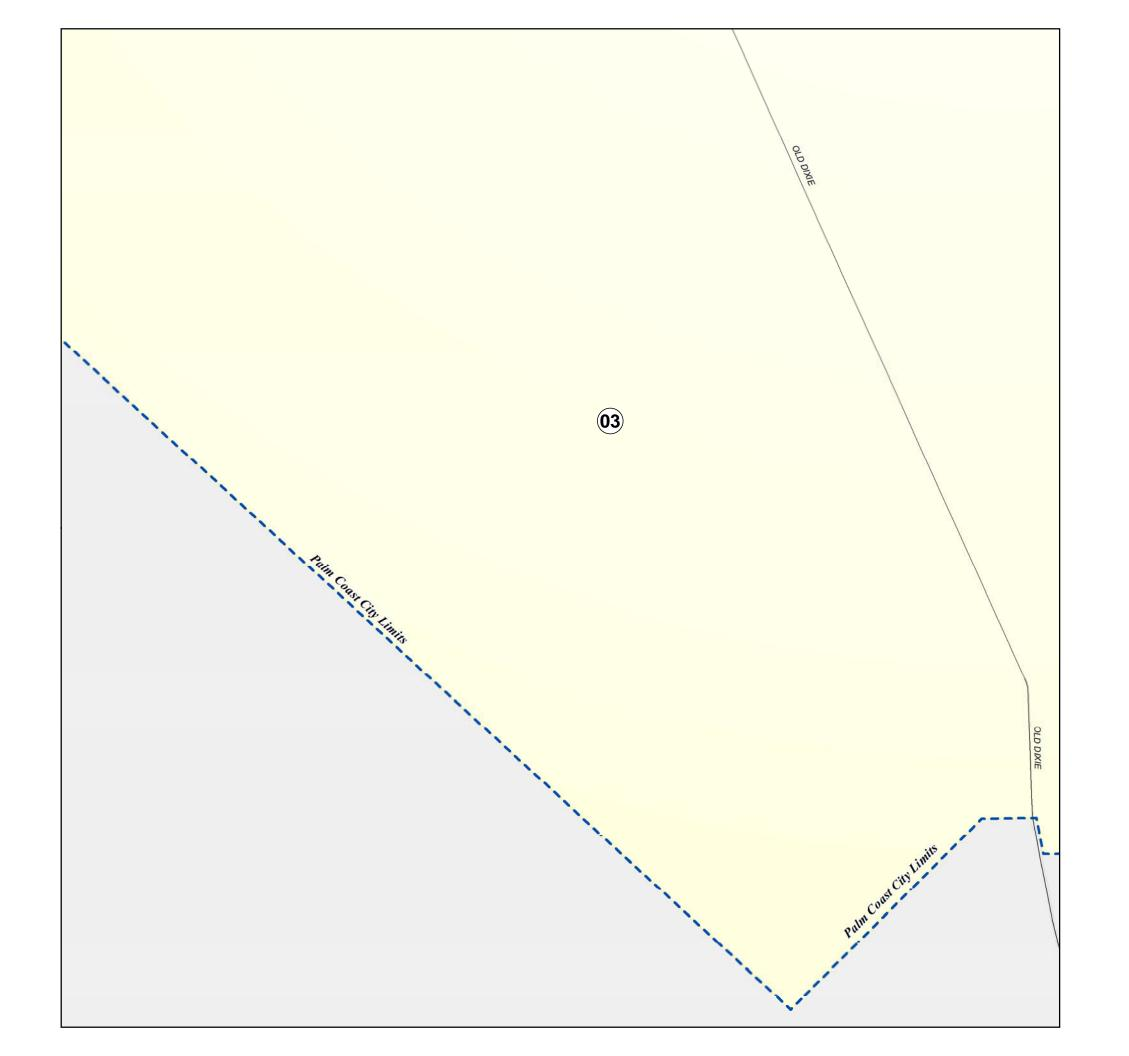
ZONE 3, PAGE 6

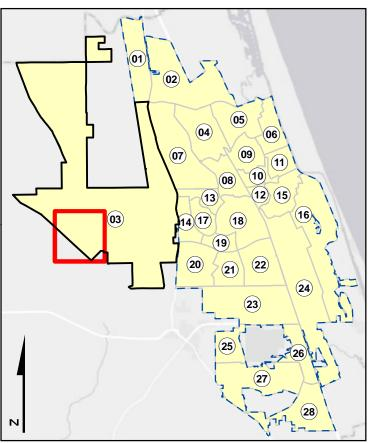









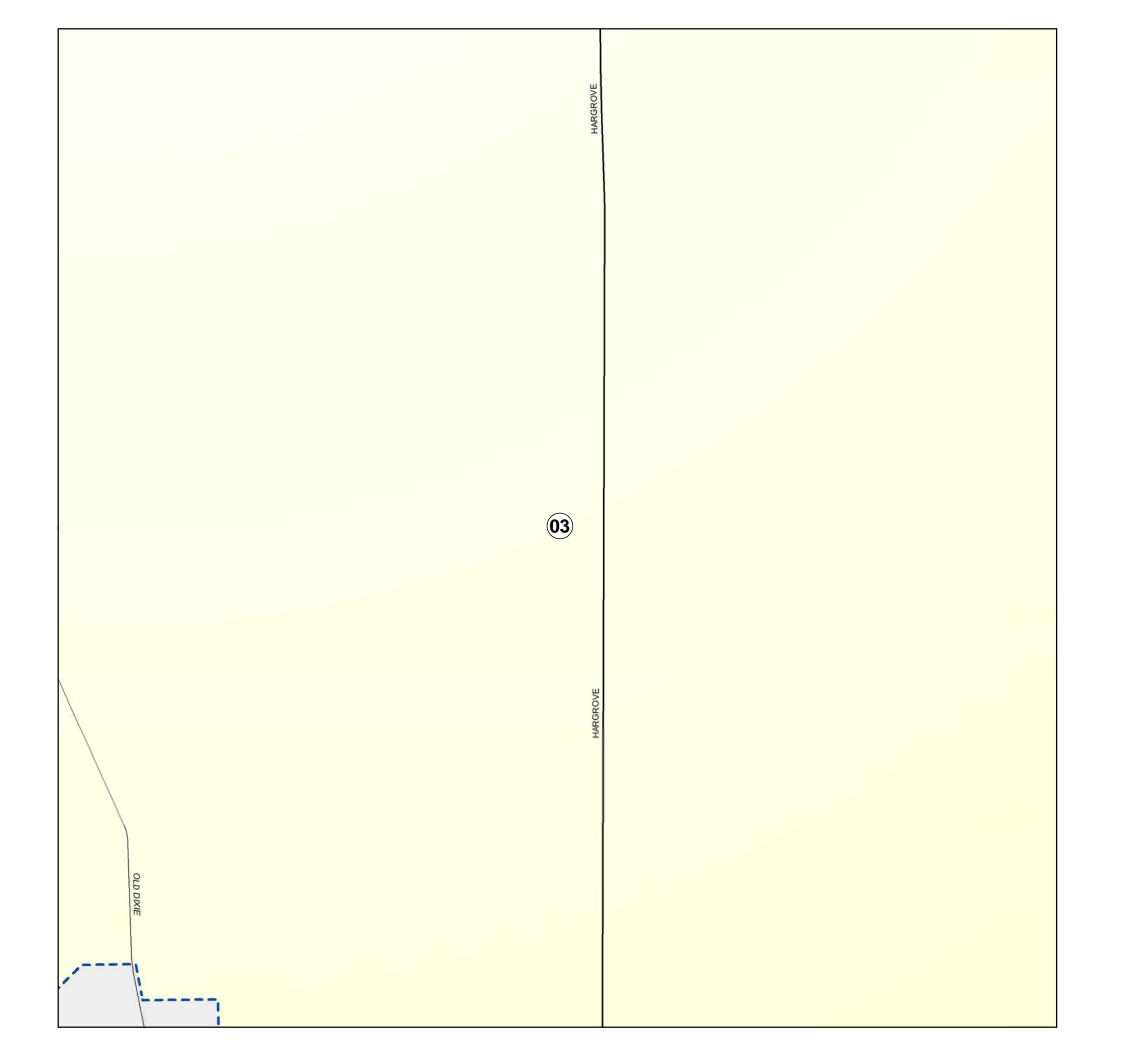


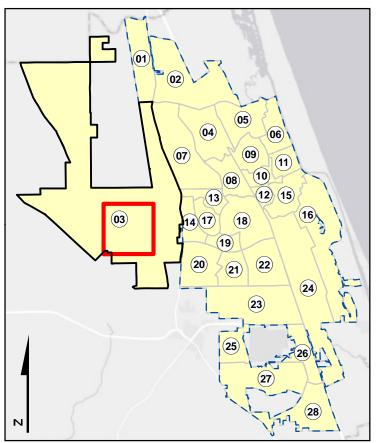






ZONE 3, PAGE 8







Code Enforcment Zones

Palm Coast City Limits

COLLECTOR

ARTERIAL

PRINCIPAL ARTERIAL

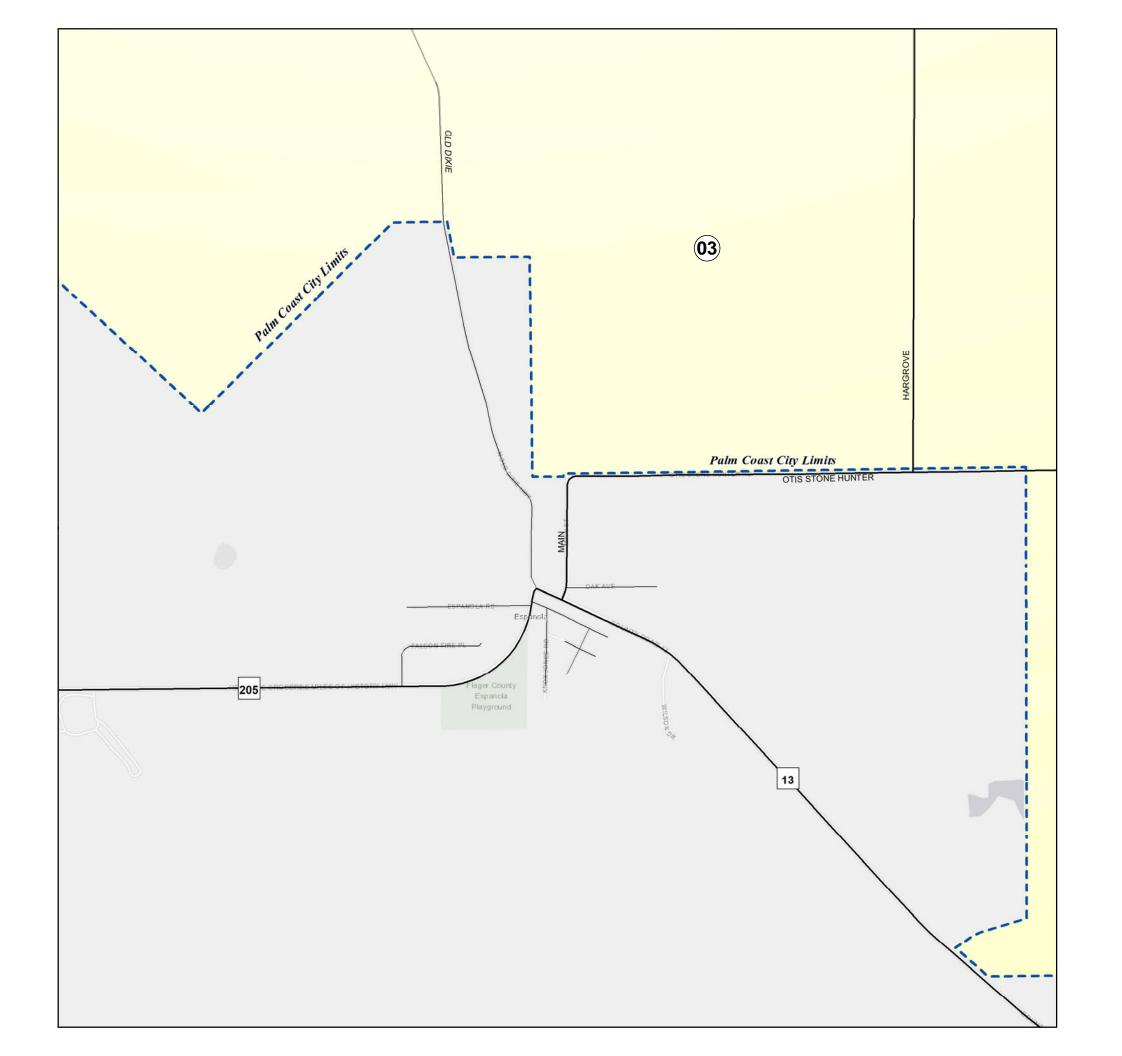
INSPECTORS

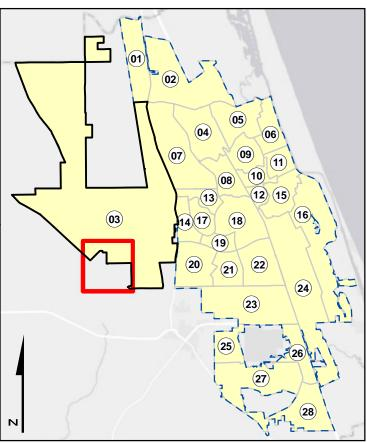
Print Date

3/23/2018

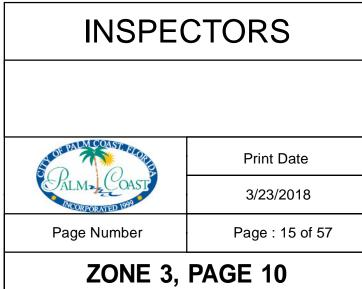
Page Number Page : 14 of 57

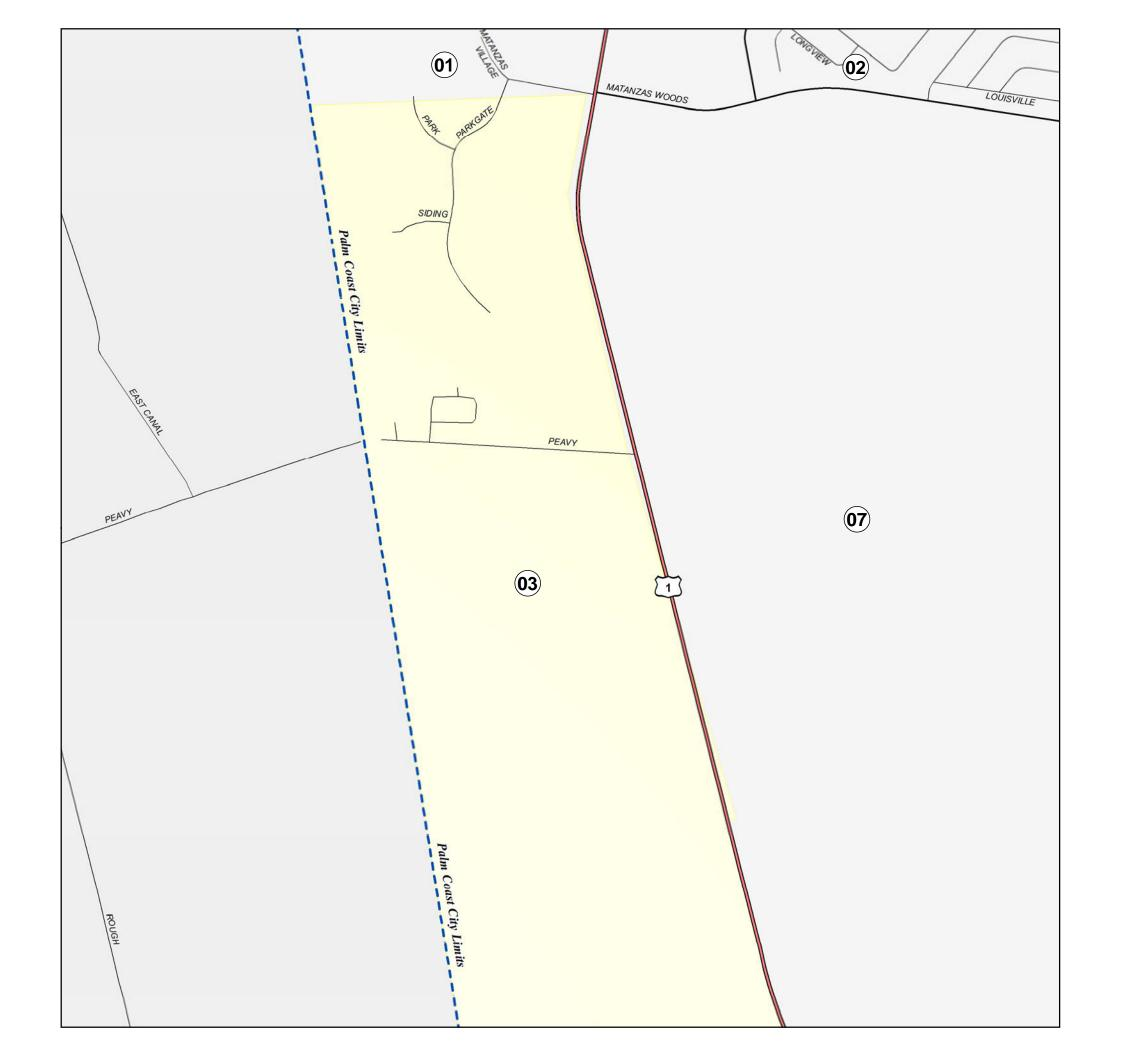
ZONE 3, PAGE 9

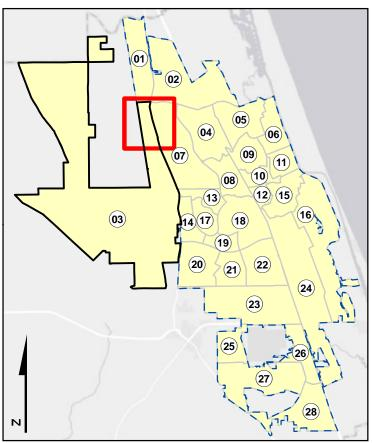


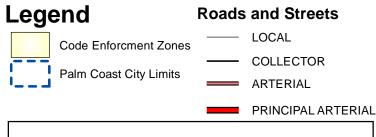


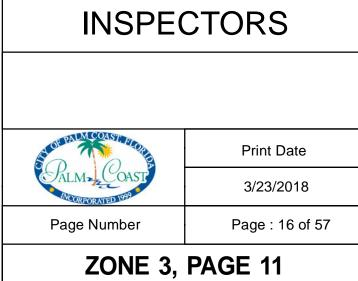


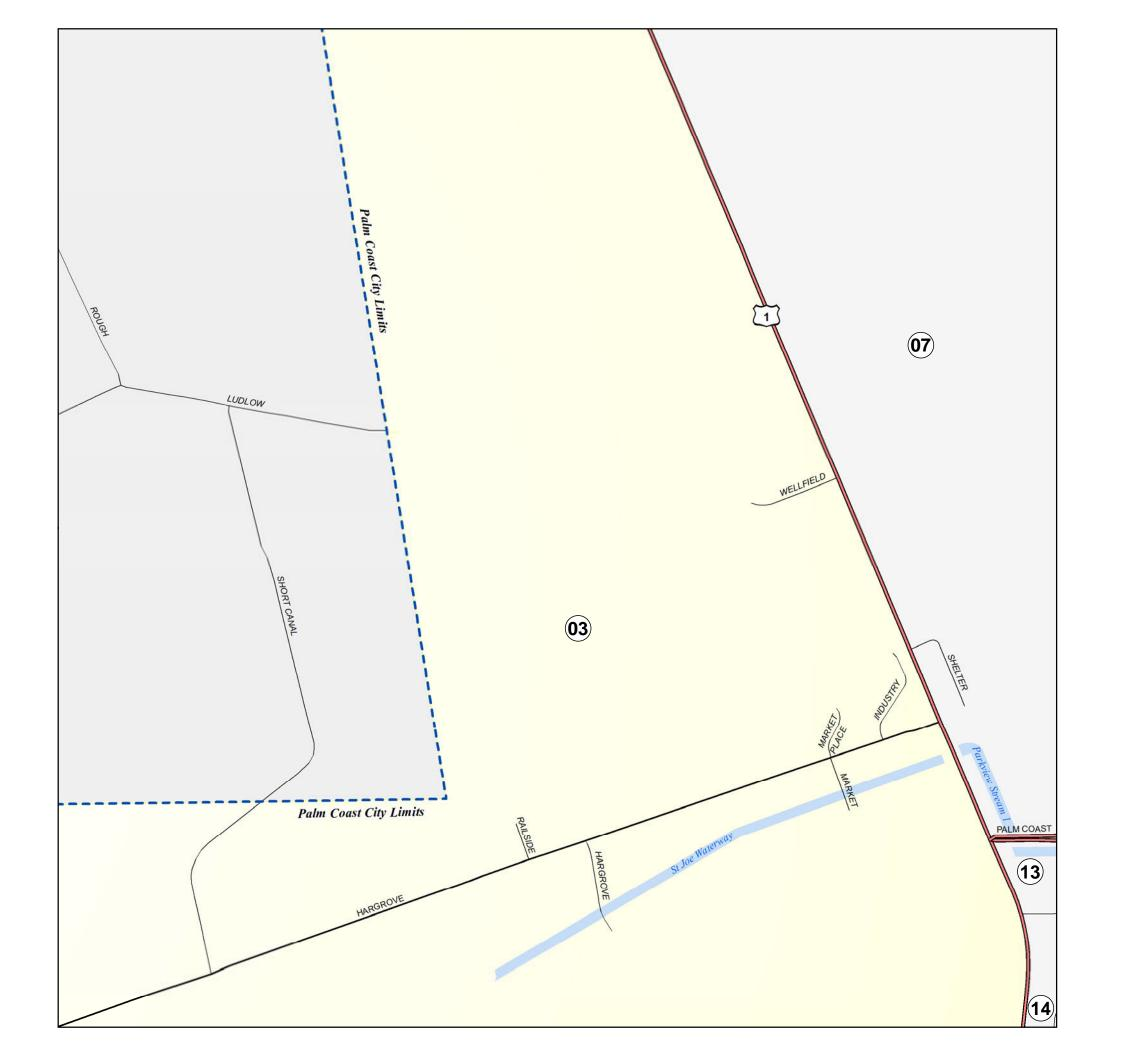


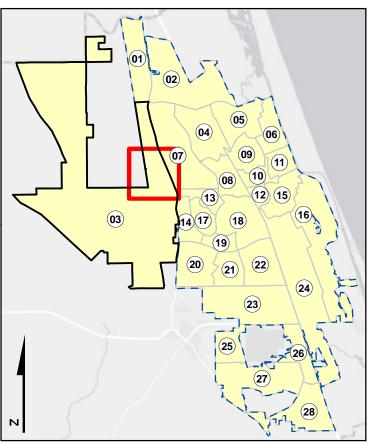










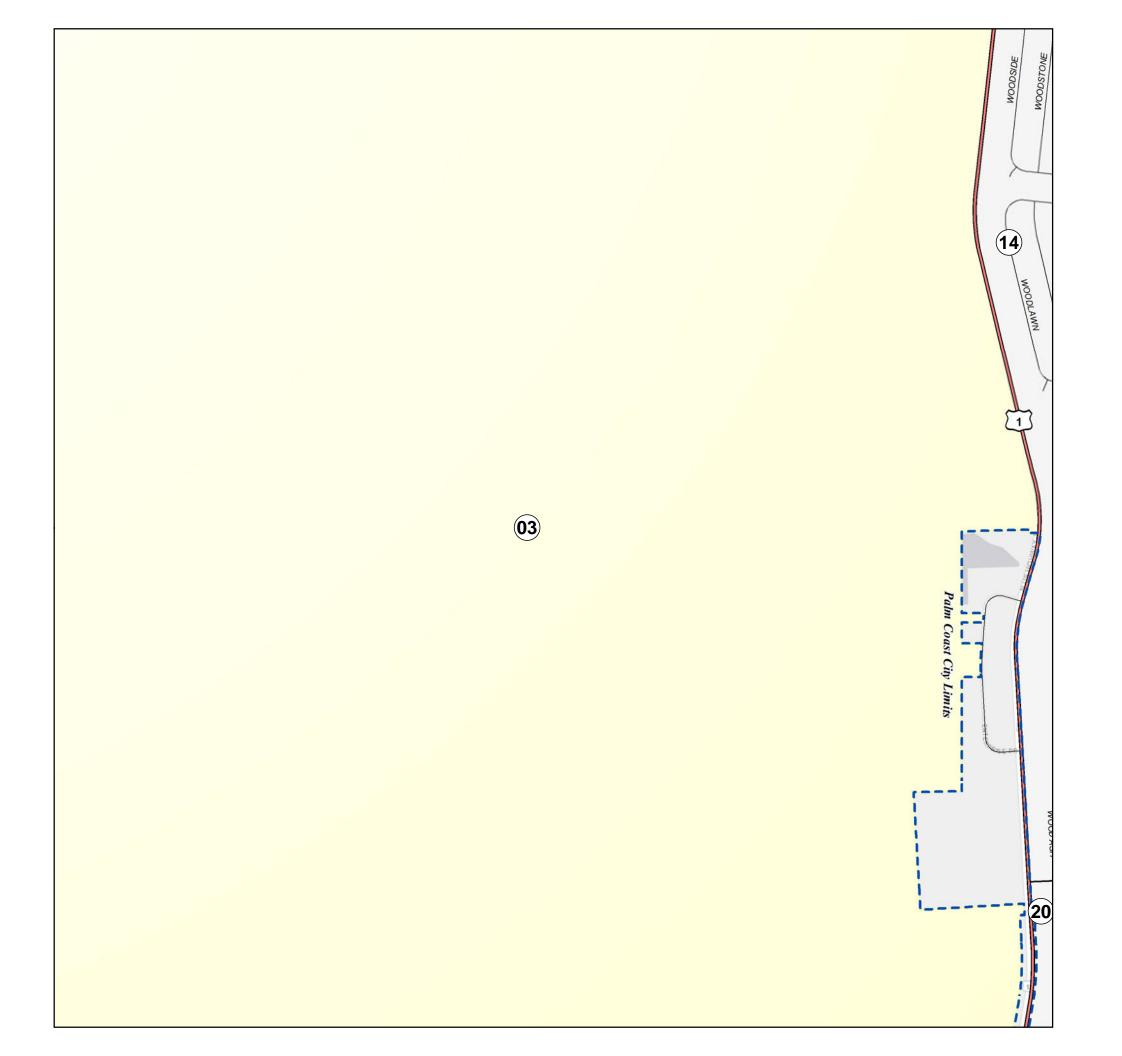


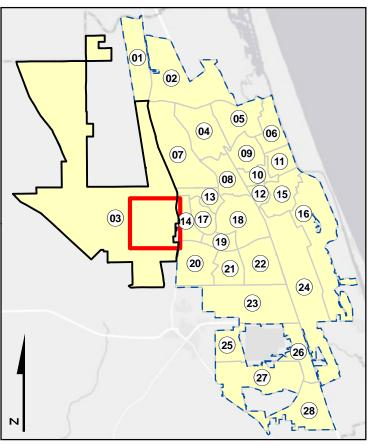


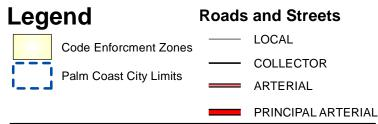
Print Date 3/23/2018 Page Number Page: 17 of 57

The City of Palm Coast prepares and uses this map/map data for its own purposes. This map/map data displays general boundaries and may not be appropriate for site specific uses. The City uses data believed to be accurate; however, a degree of error is inherent in all maps. This map/map data is distributed AS-IS without warranties of any kind, either expressed or implied including, but not limited to, warranties of suitability to a particular purpose or use. This map/map data is intended for use only at the published scale. Detailed on-the-ground surveys and historical analyses of sites may differ substantially from this map/map data.

ZONE 3, PAGE 12



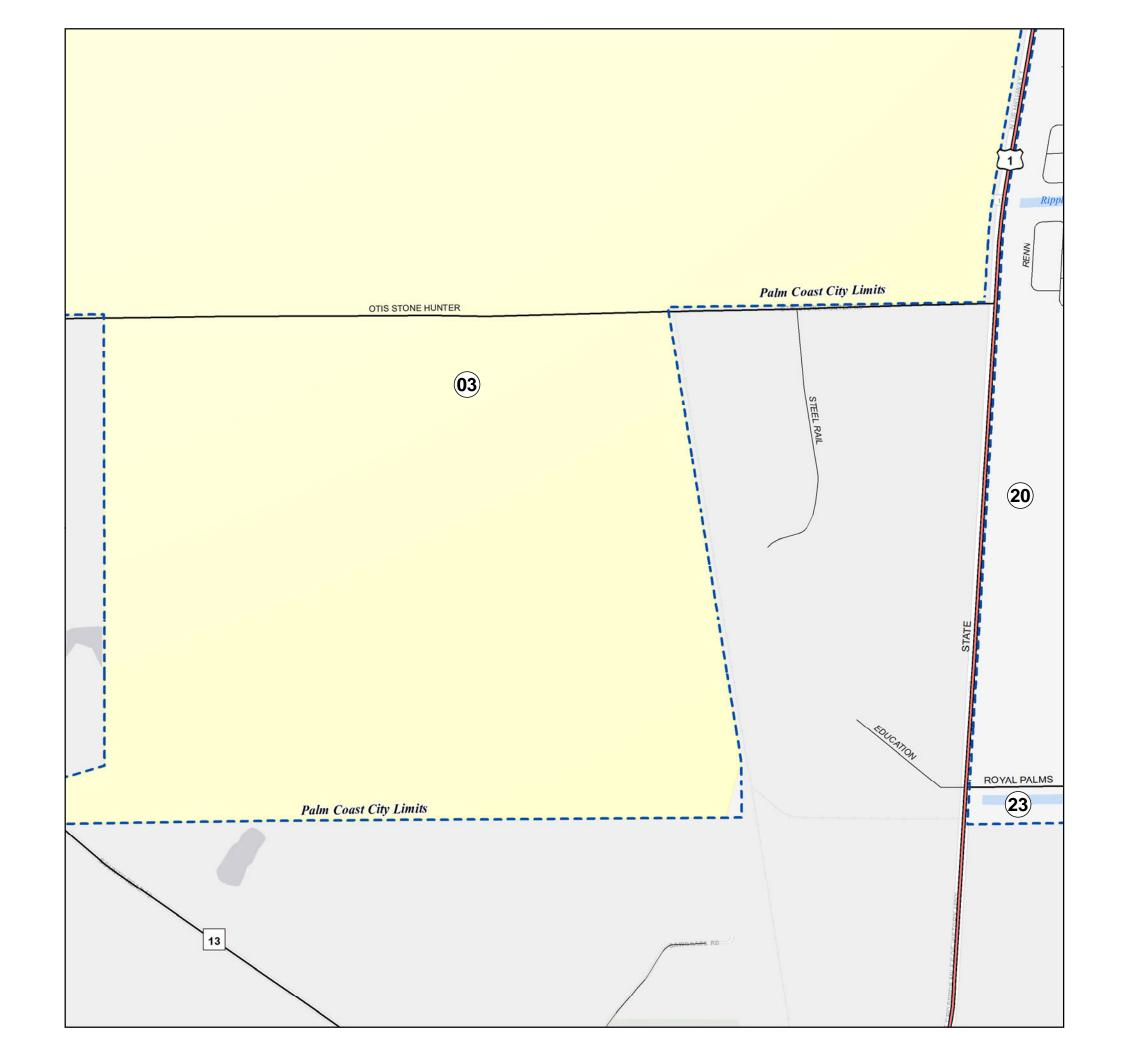


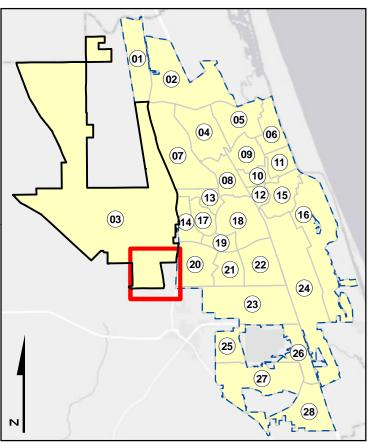




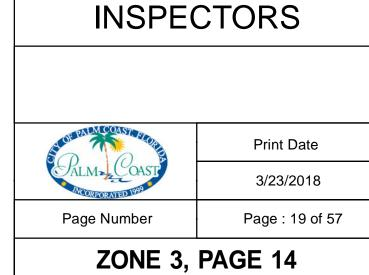
PALM COAST	Print Date
	3/23/2018
Page Number	Page : 18 of 57

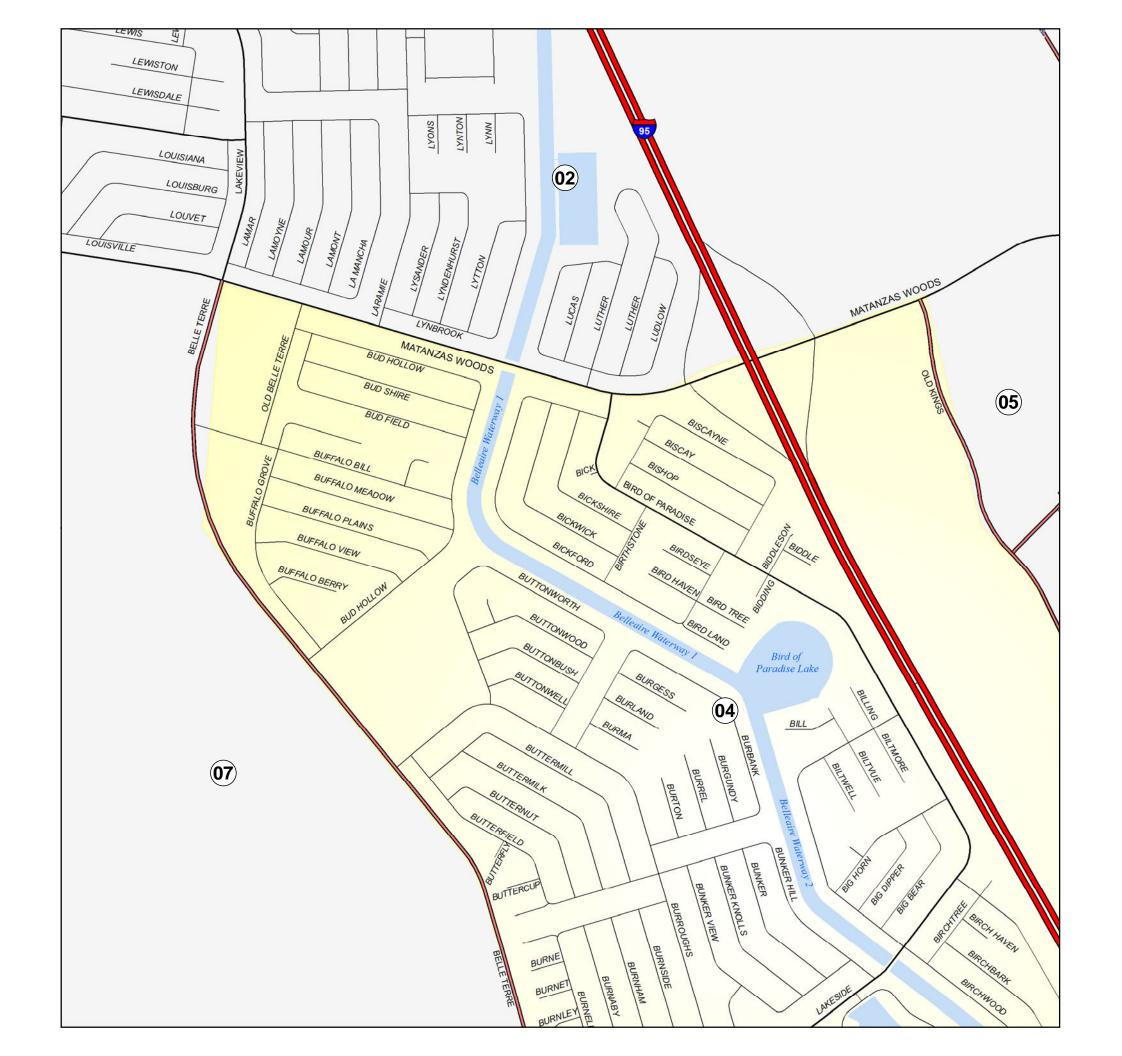
ZONE 3, PAGE 13

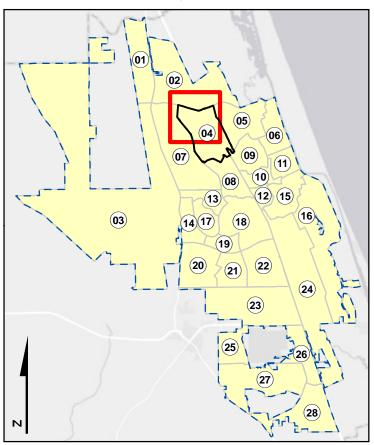




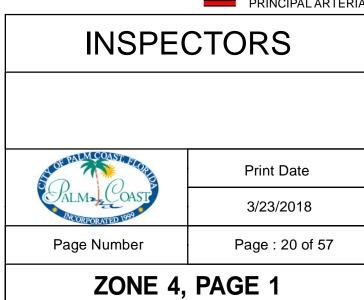






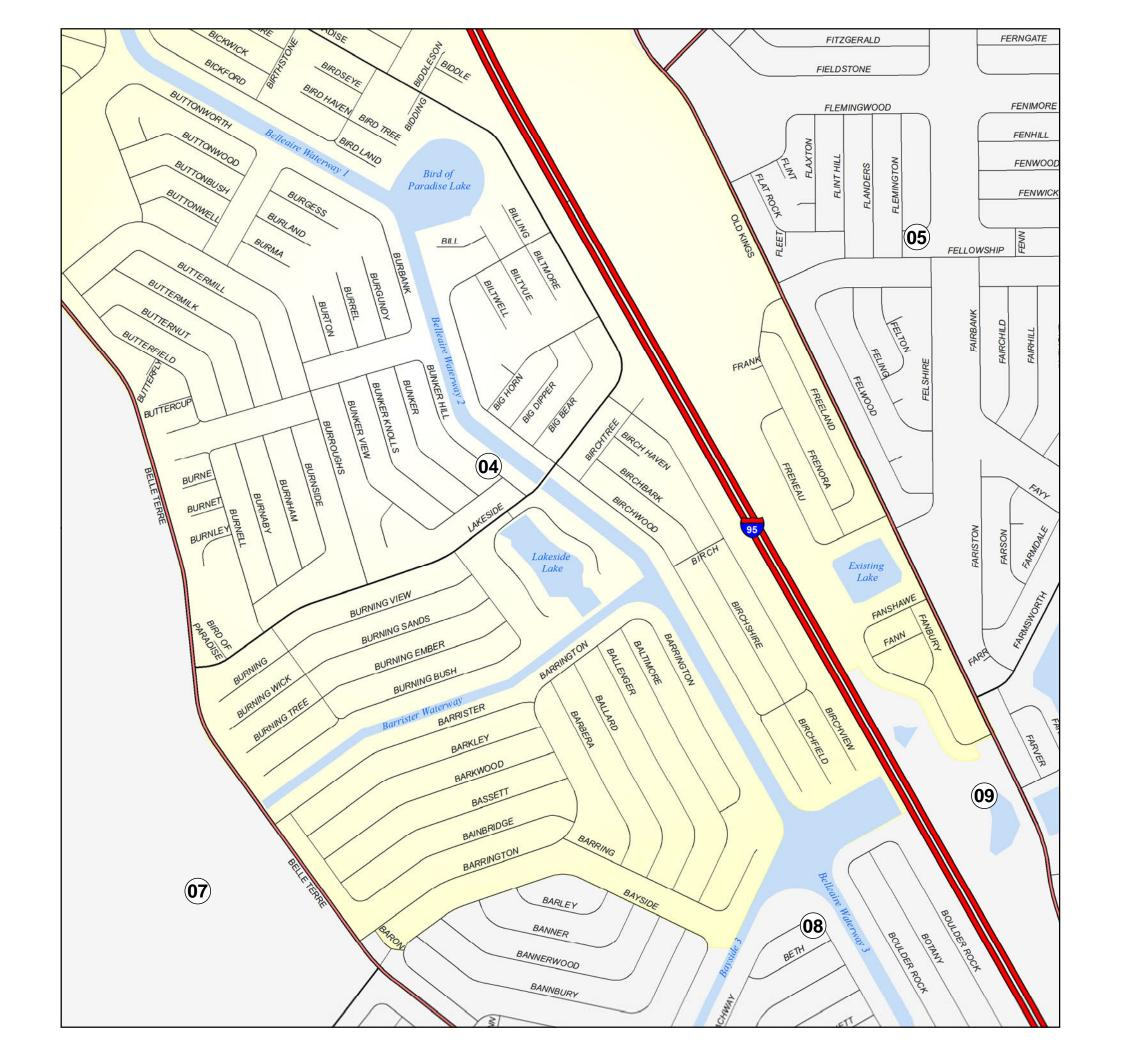


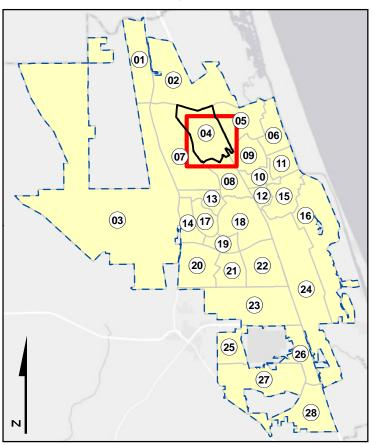


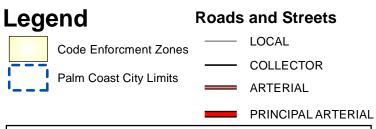


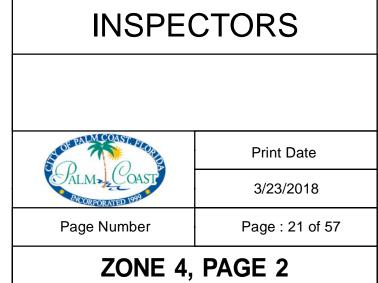
The City of Palm Coast prepares and uses this map/map data for its own purposes. This map/map data displays general boundaries and may not be appropriate for site specific uses. The City uses data believed to be accurate; however, a degree of error is inherent in all maps. This map/map data is distributed AS-IS without warranties of any kind, either expressed or implied including, but not limited to, warranties of suitability to a particular purpose or use. This map/map data is intended for use only at the published scale. Detailed on-the-ground surveys and historical analyses of

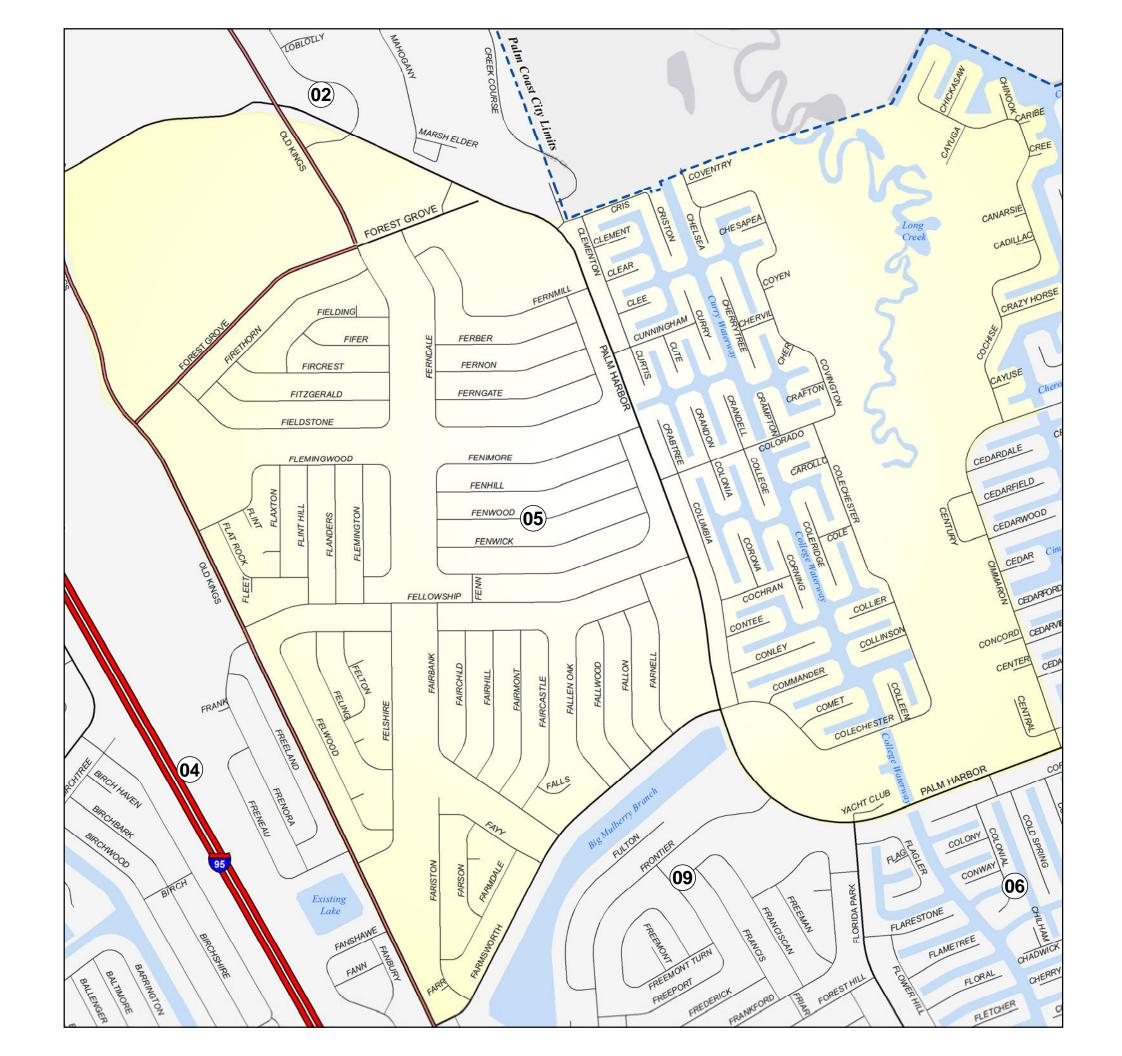
sites may differ substantially from this map/map data.

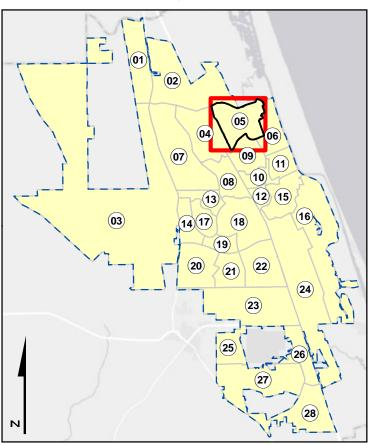









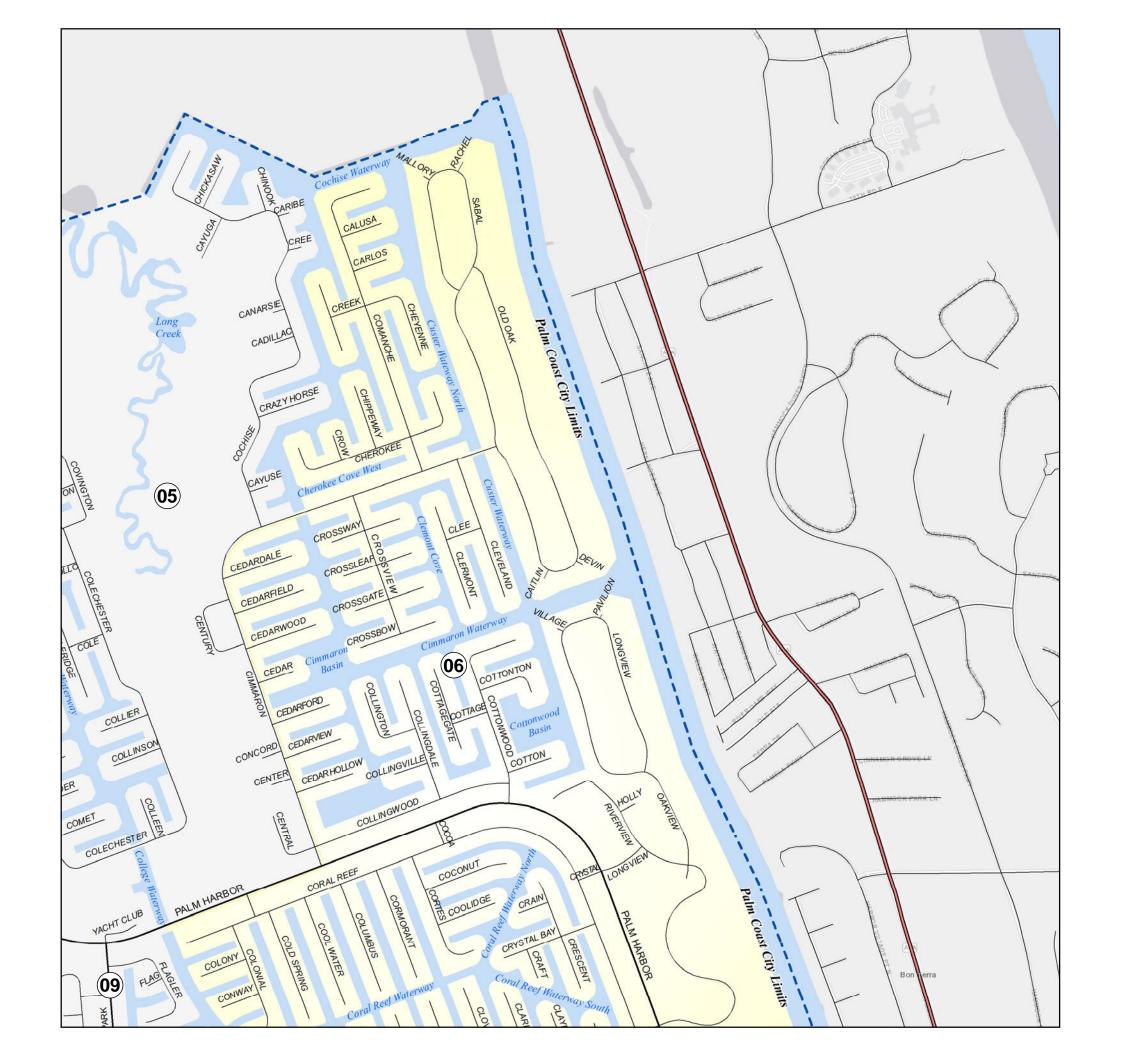


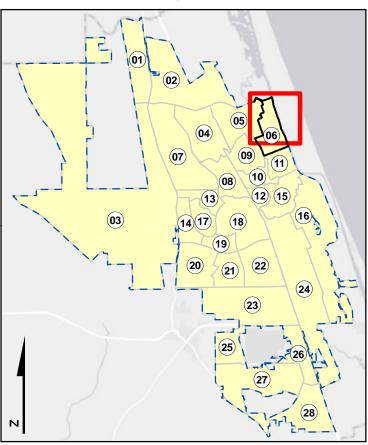




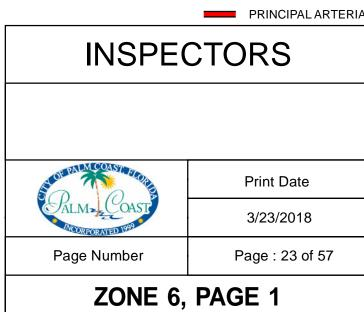


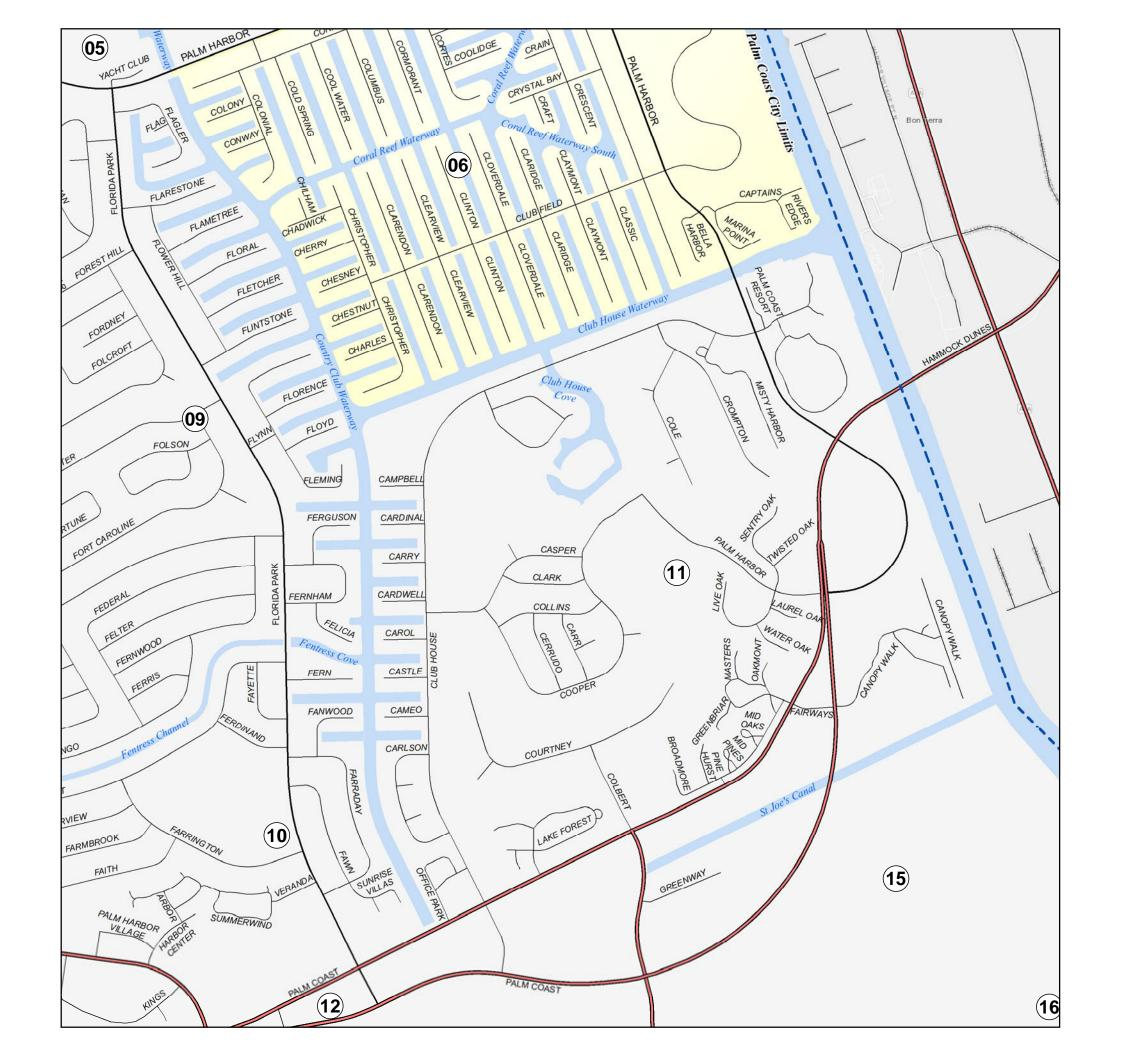
ZONE 5, PAGE 1

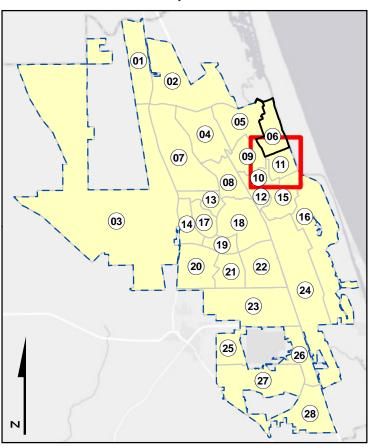







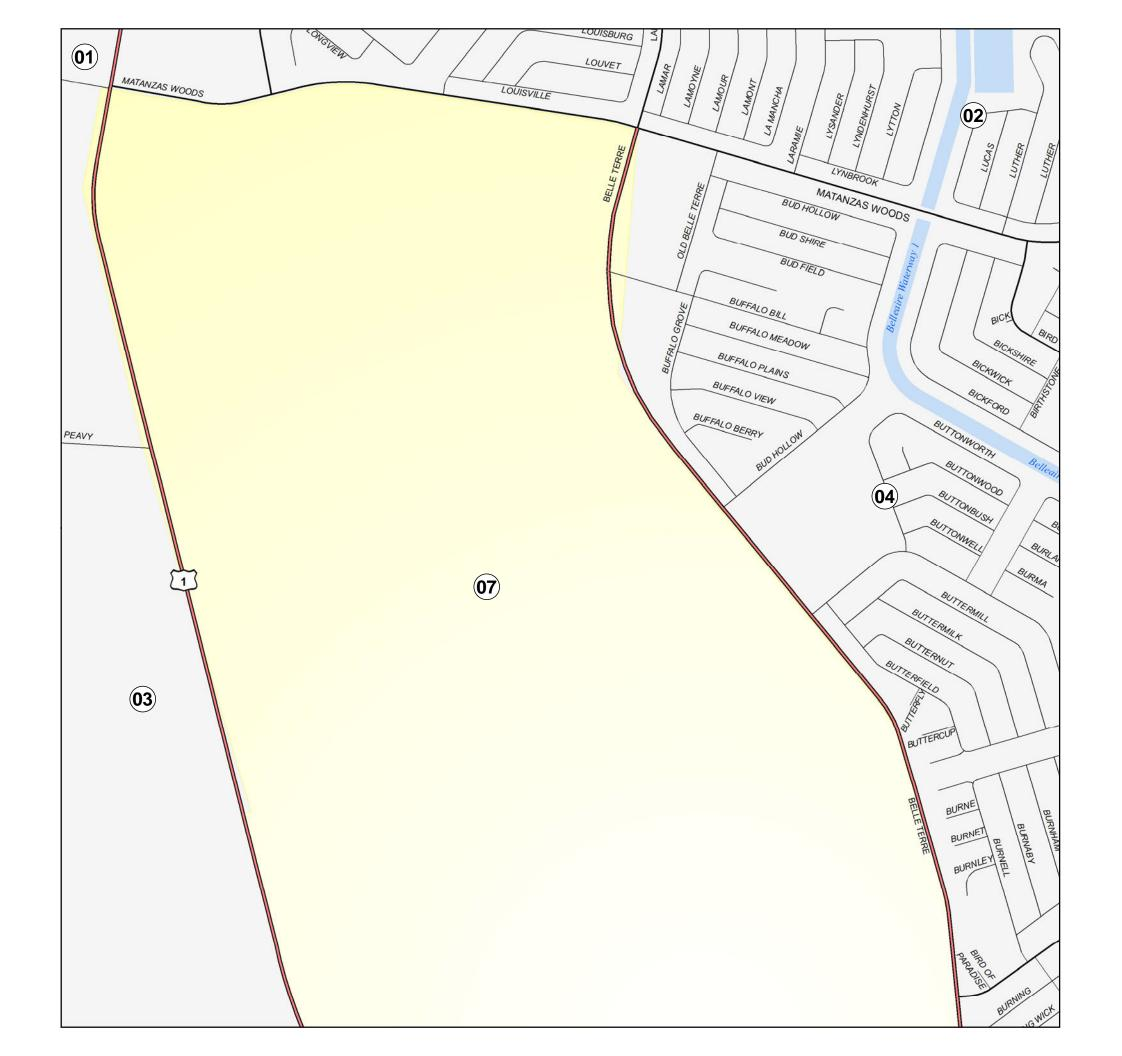


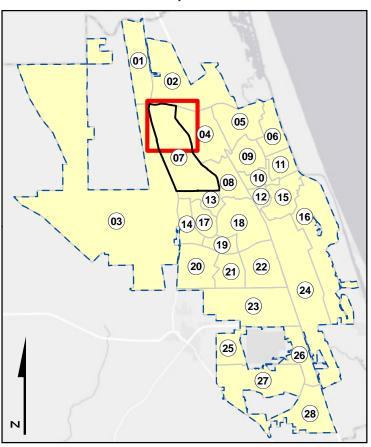




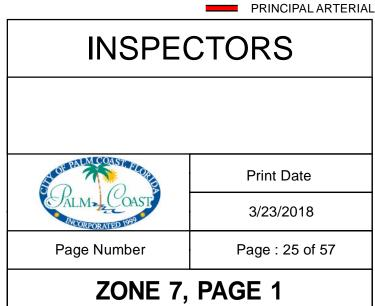


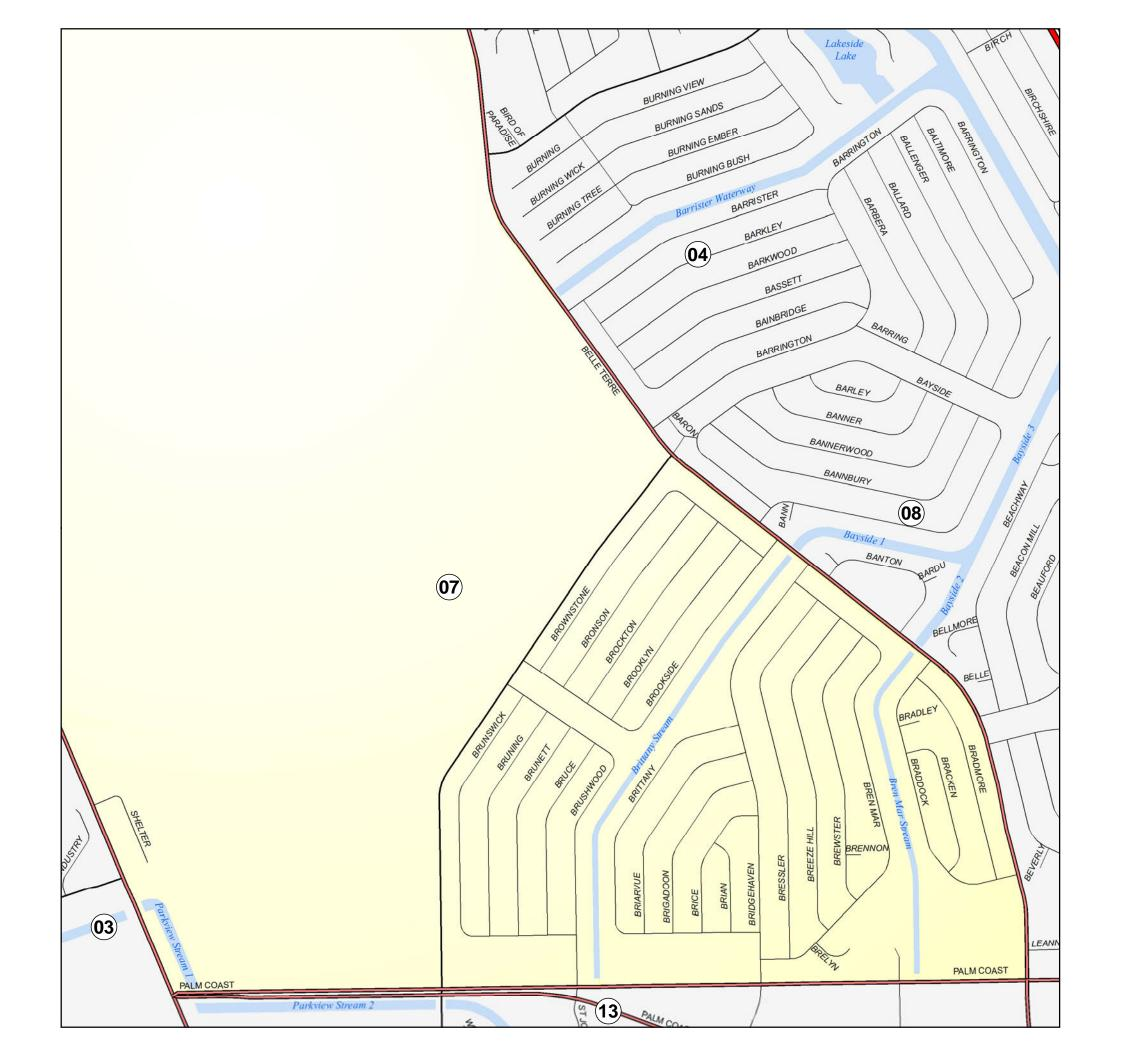


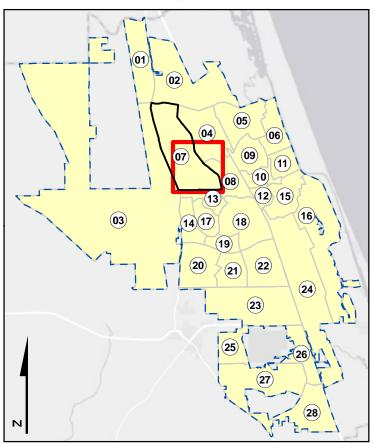


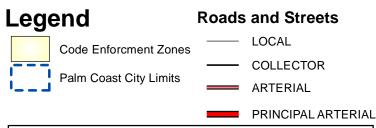


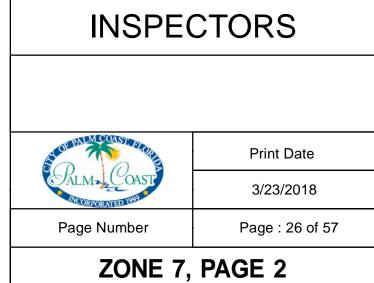


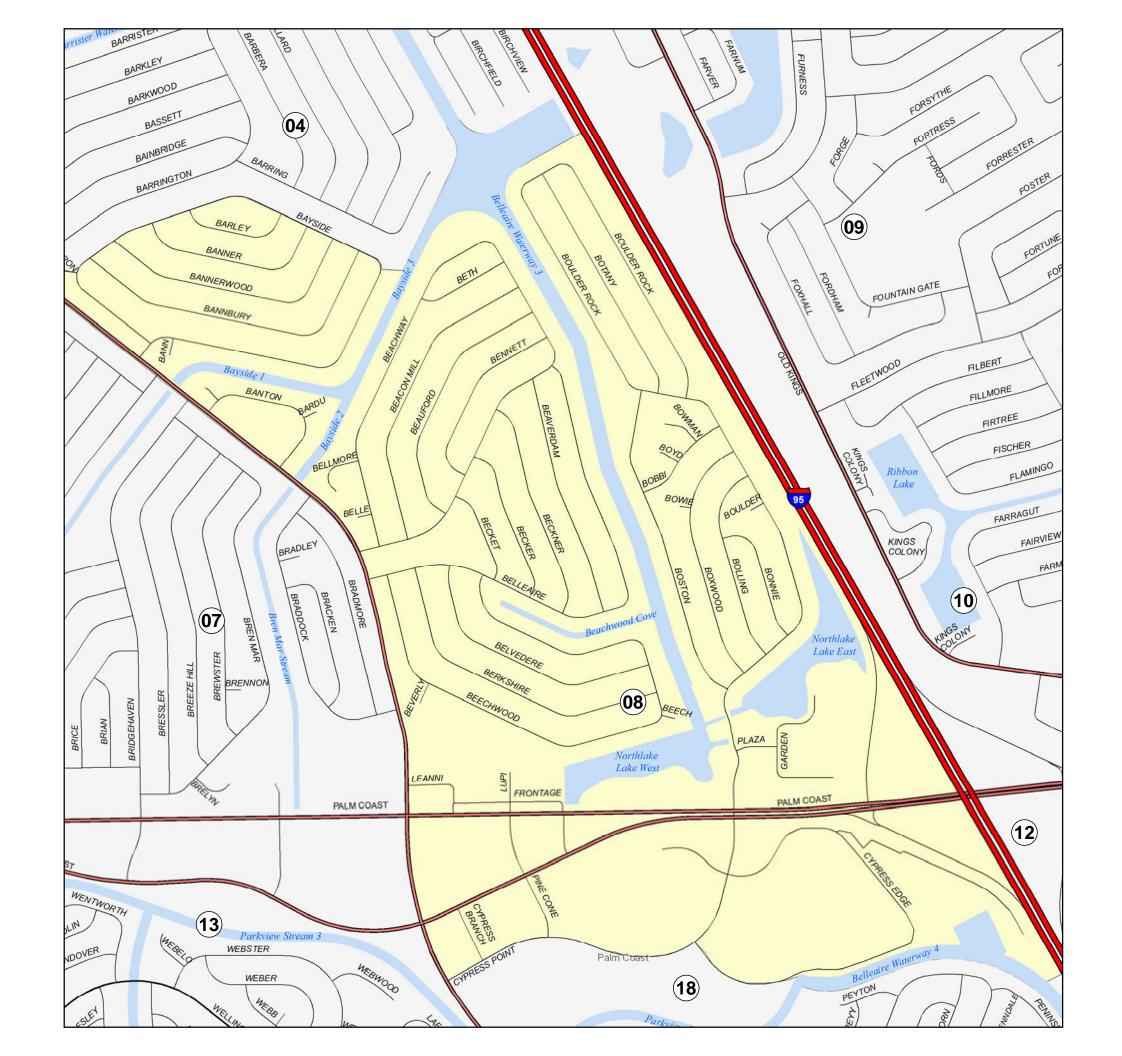


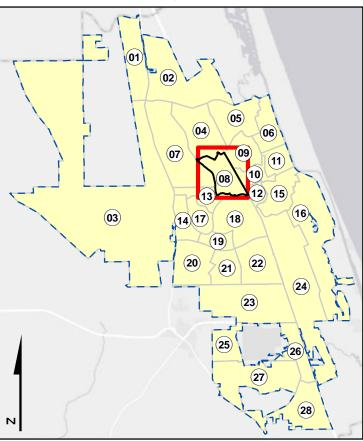


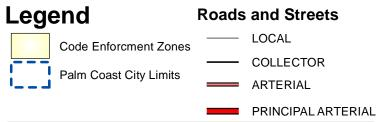


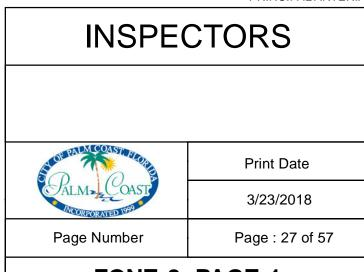




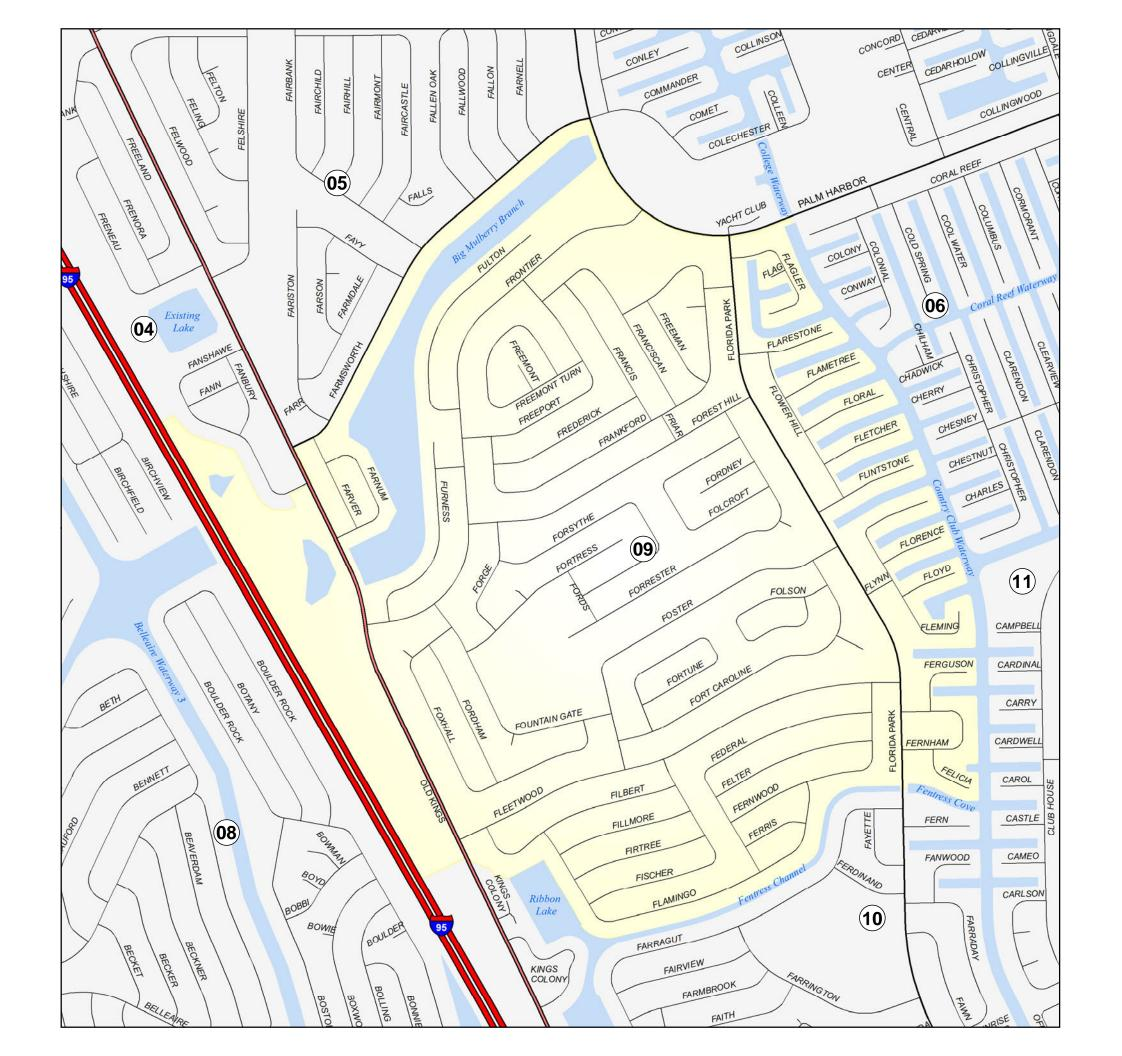


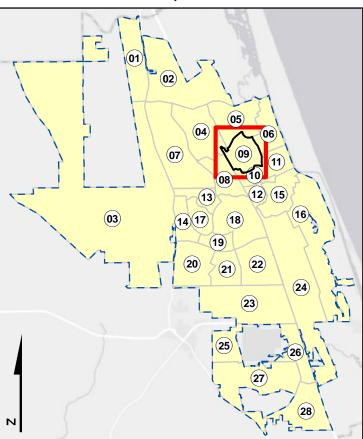






ZONE 8, PAGE 1







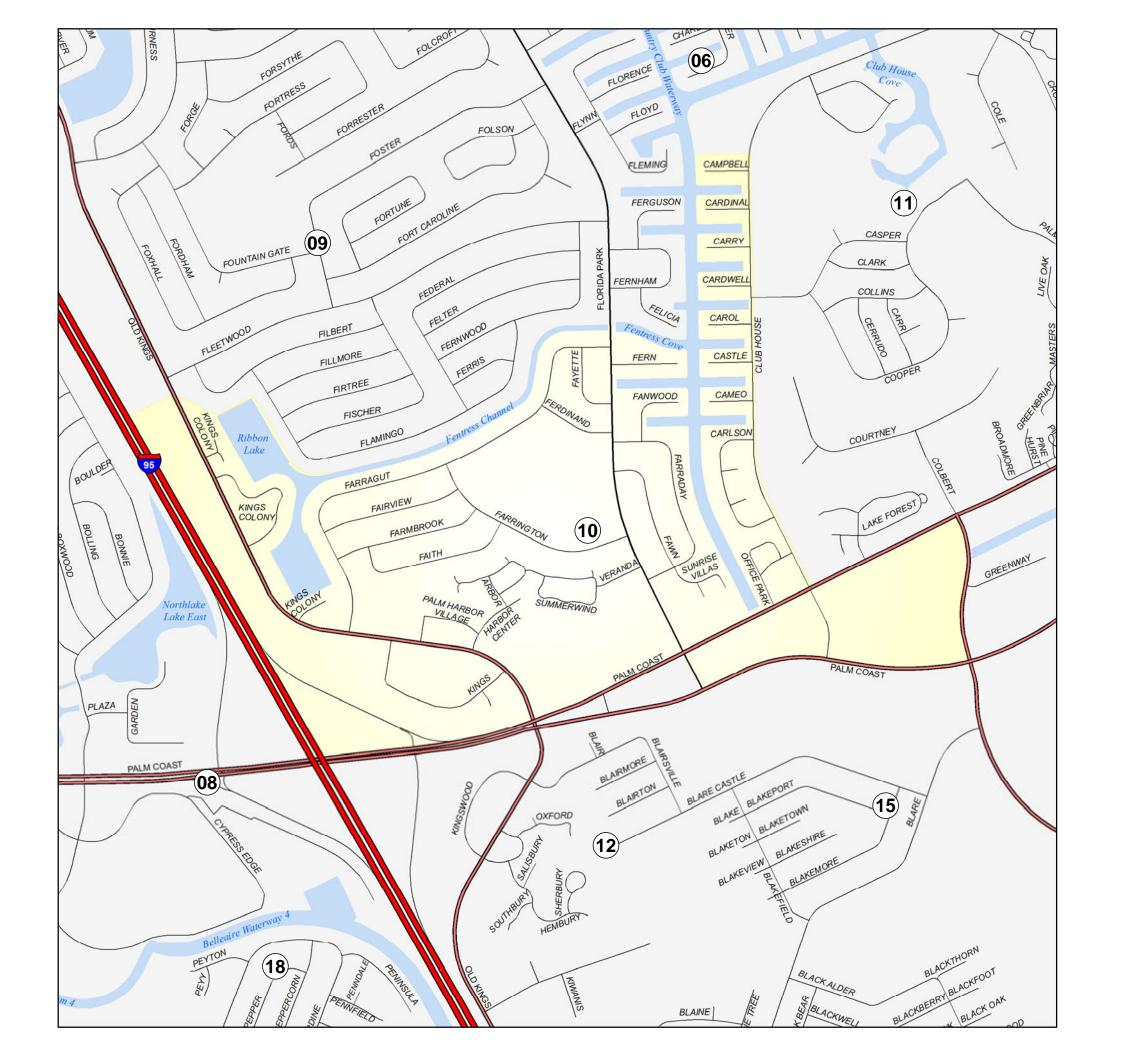
Print Date 3/23/2018

ZONE 9, PAGE 1

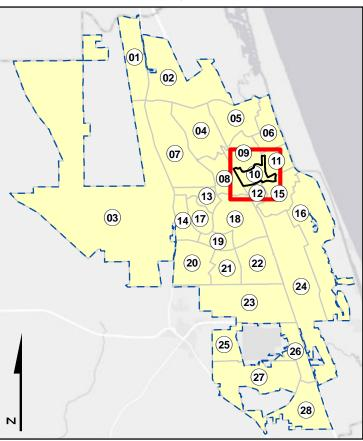
Page Number

The City of Palm Coast prepares and uses this map/map data for its own purposes. This map/map data displays general boundaries and may not be appropriate for site specific uses. The City uses data believed to be accurate; however, a degree of error is inherent in all maps. This map/map data is distributed AS-IS without warranties of any kind, either expressed or implied including, but not limited to, warranties of suitability to a particular purpose or use. This map/map data is intended for use only at the published scale. Detailed on-the-ground surveys and historical analyses of sites may differ substantially from this map/map data.

Page: 28 of 57

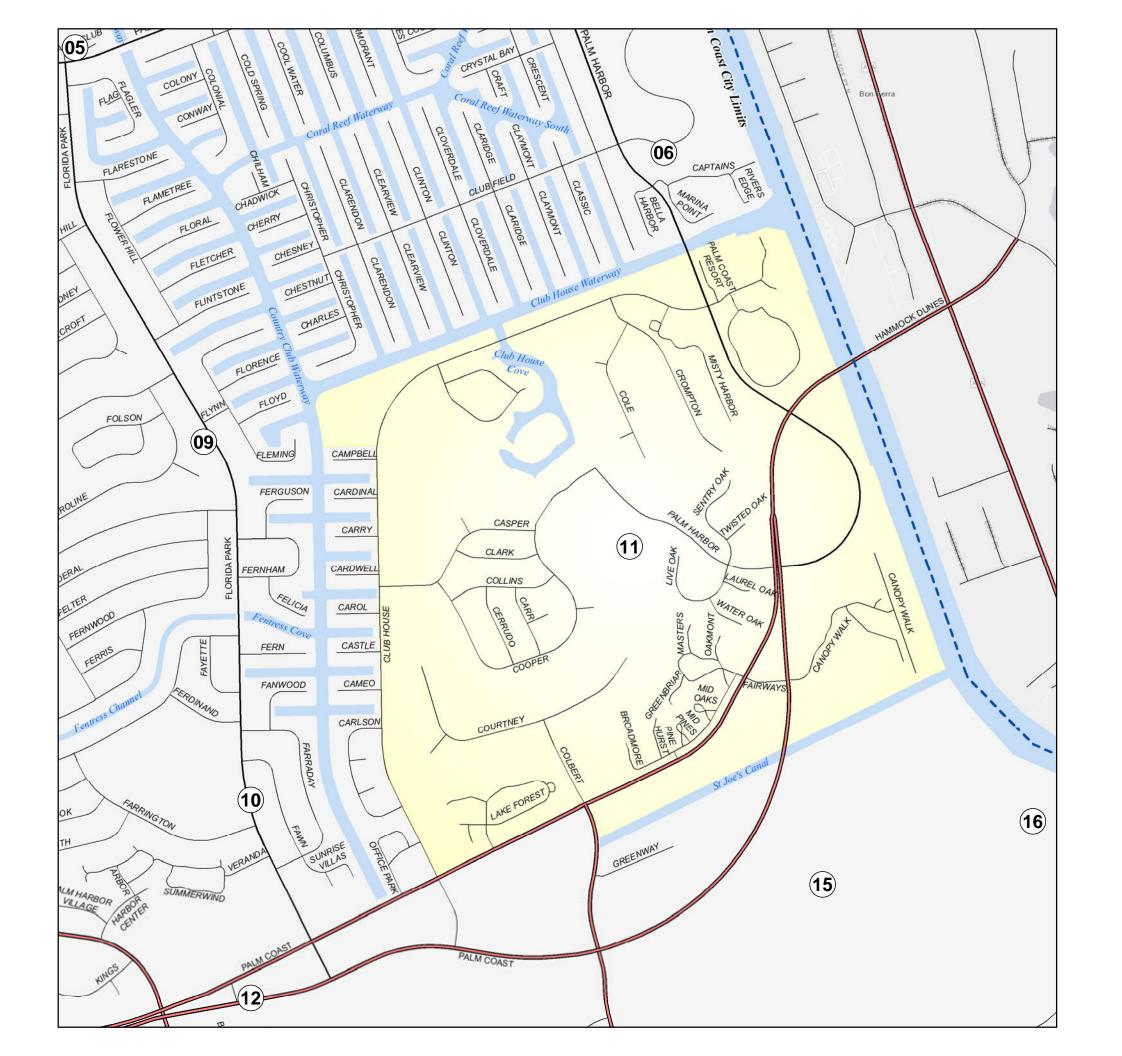


ZONE 10, PAGE 1

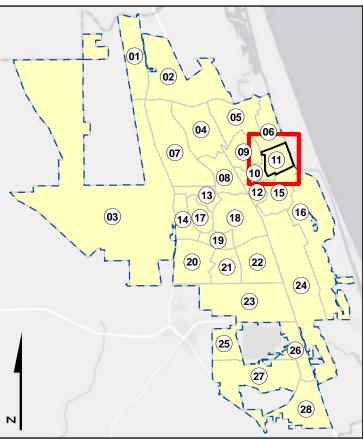


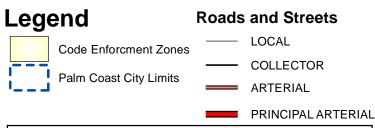


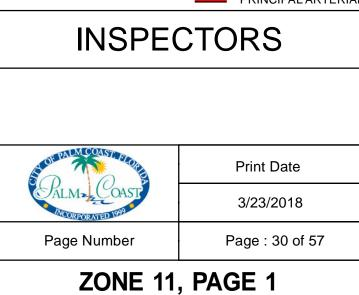
PRINCIPAL ARTERIA INSPECTORS Print Date 3/23/2018 Page Number Page: 29 of 57 ZONE 10, PAGE 1

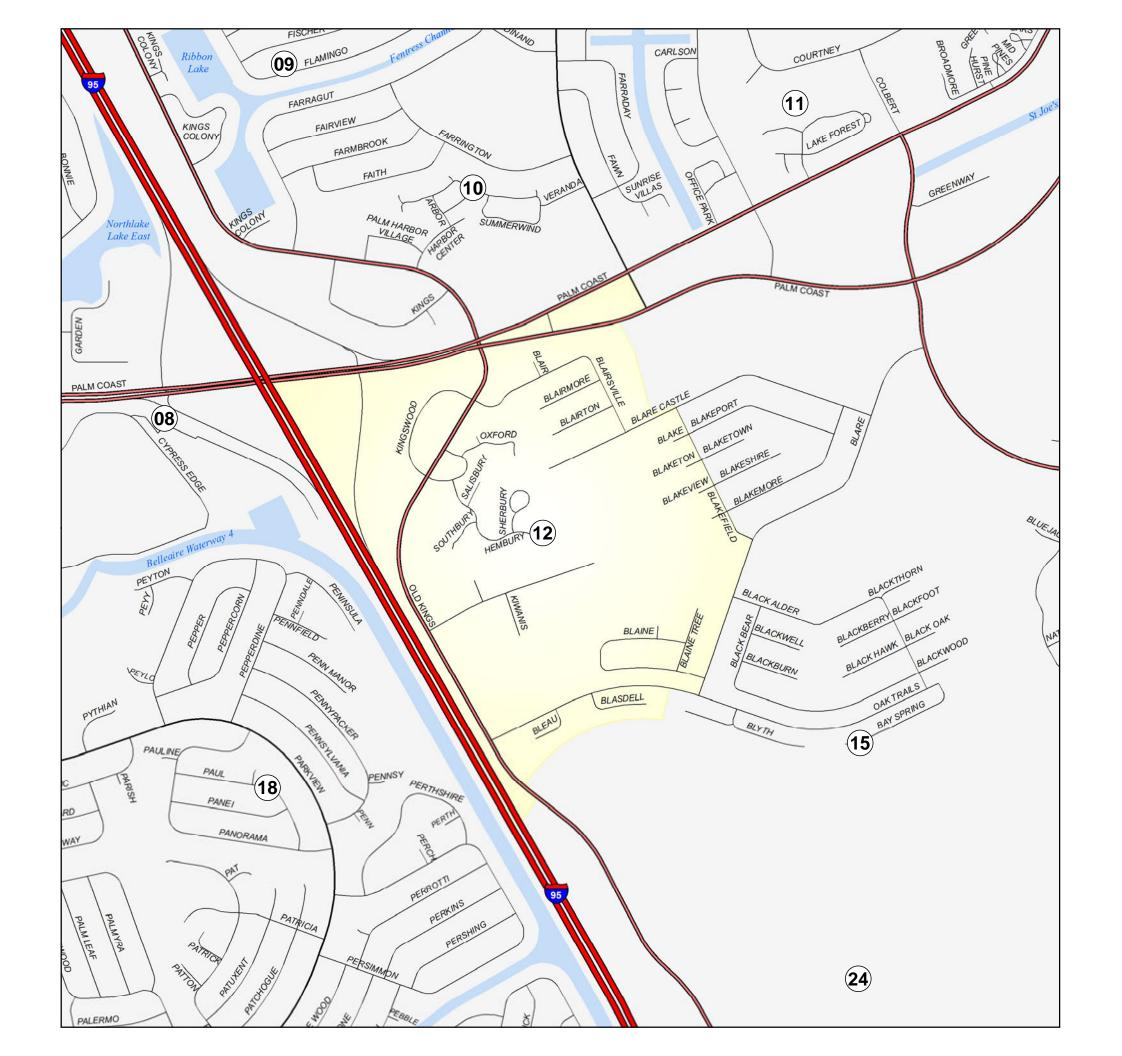


ZONE 11, PAGE 1

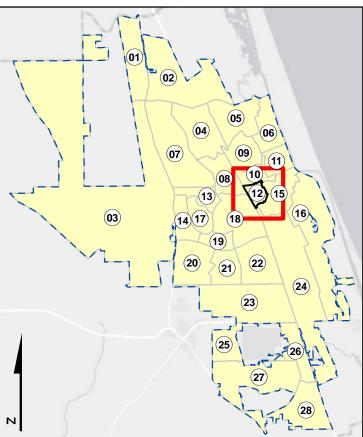





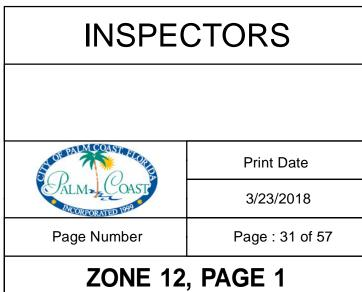


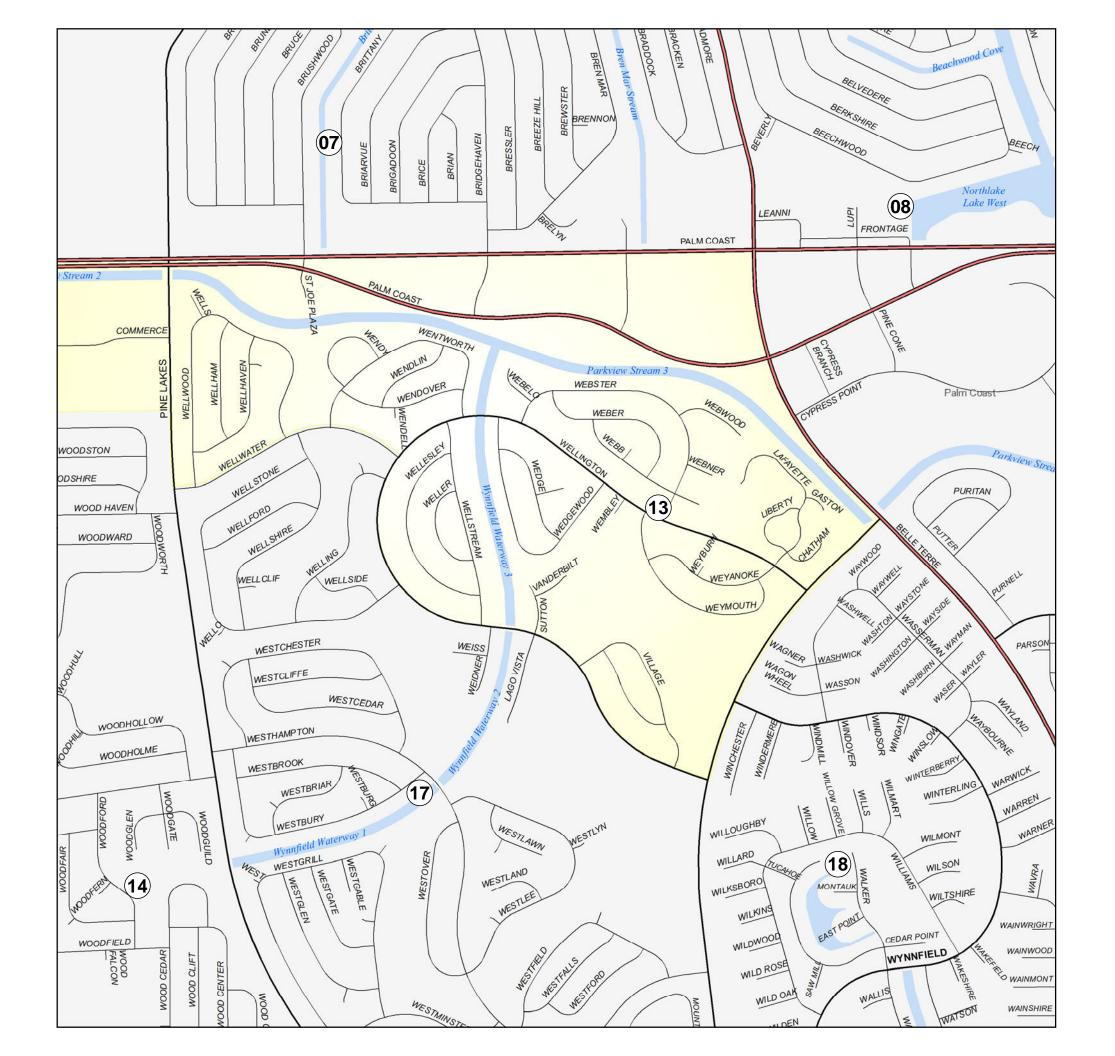


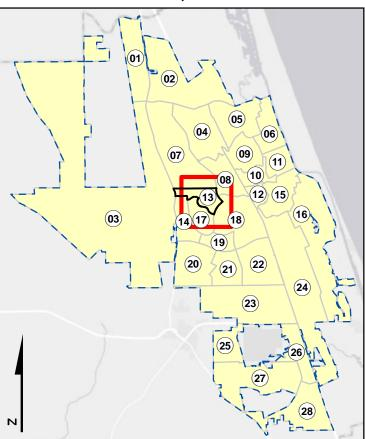
ZONE 12, PAGE 1



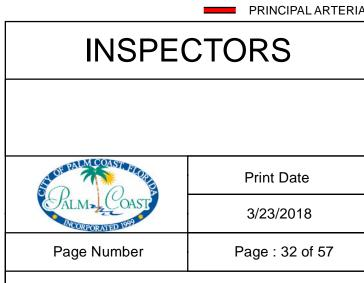




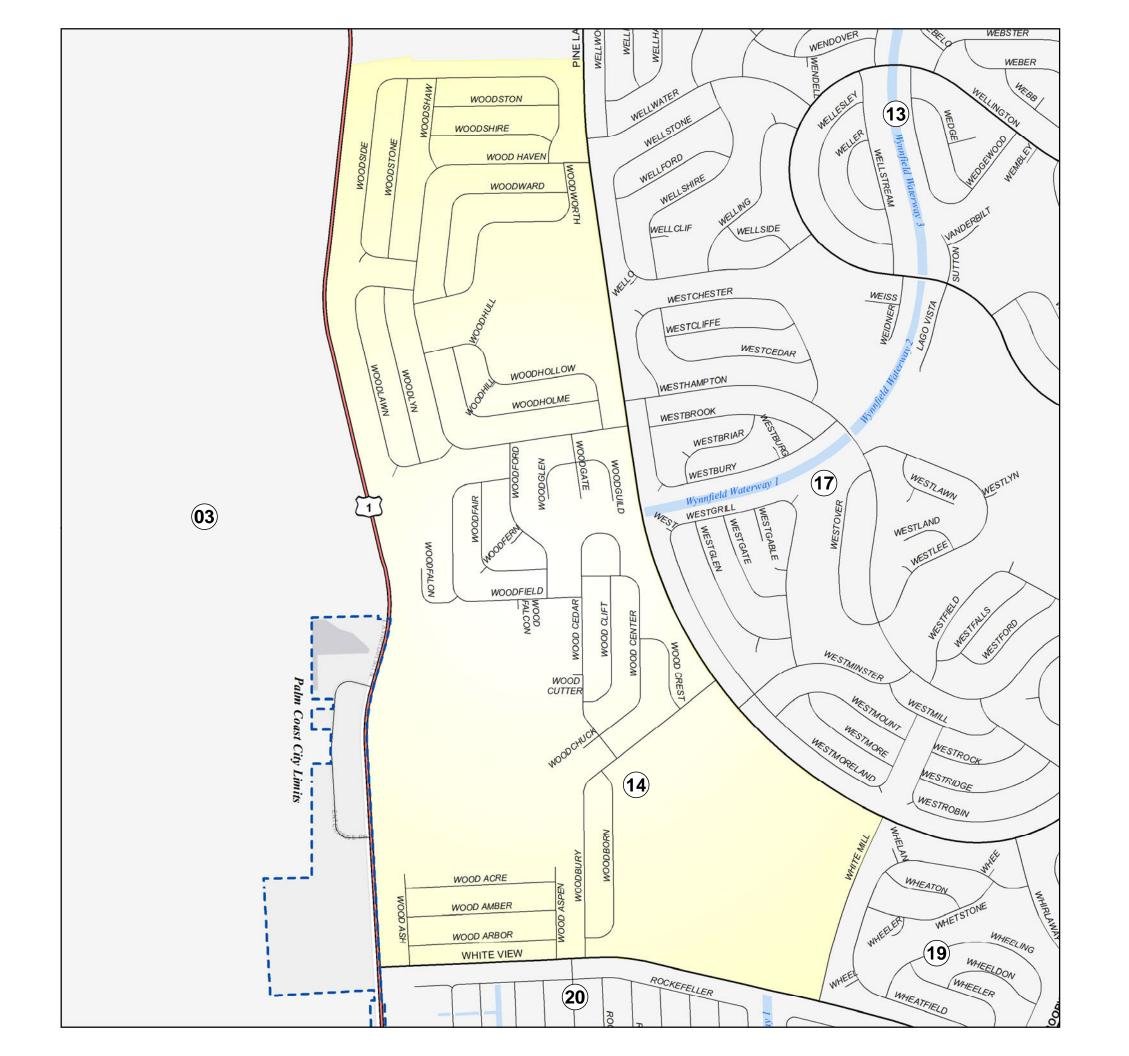




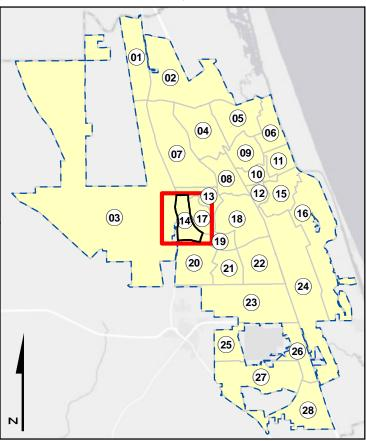


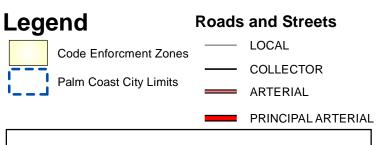



ZONE 13, PAGE 1



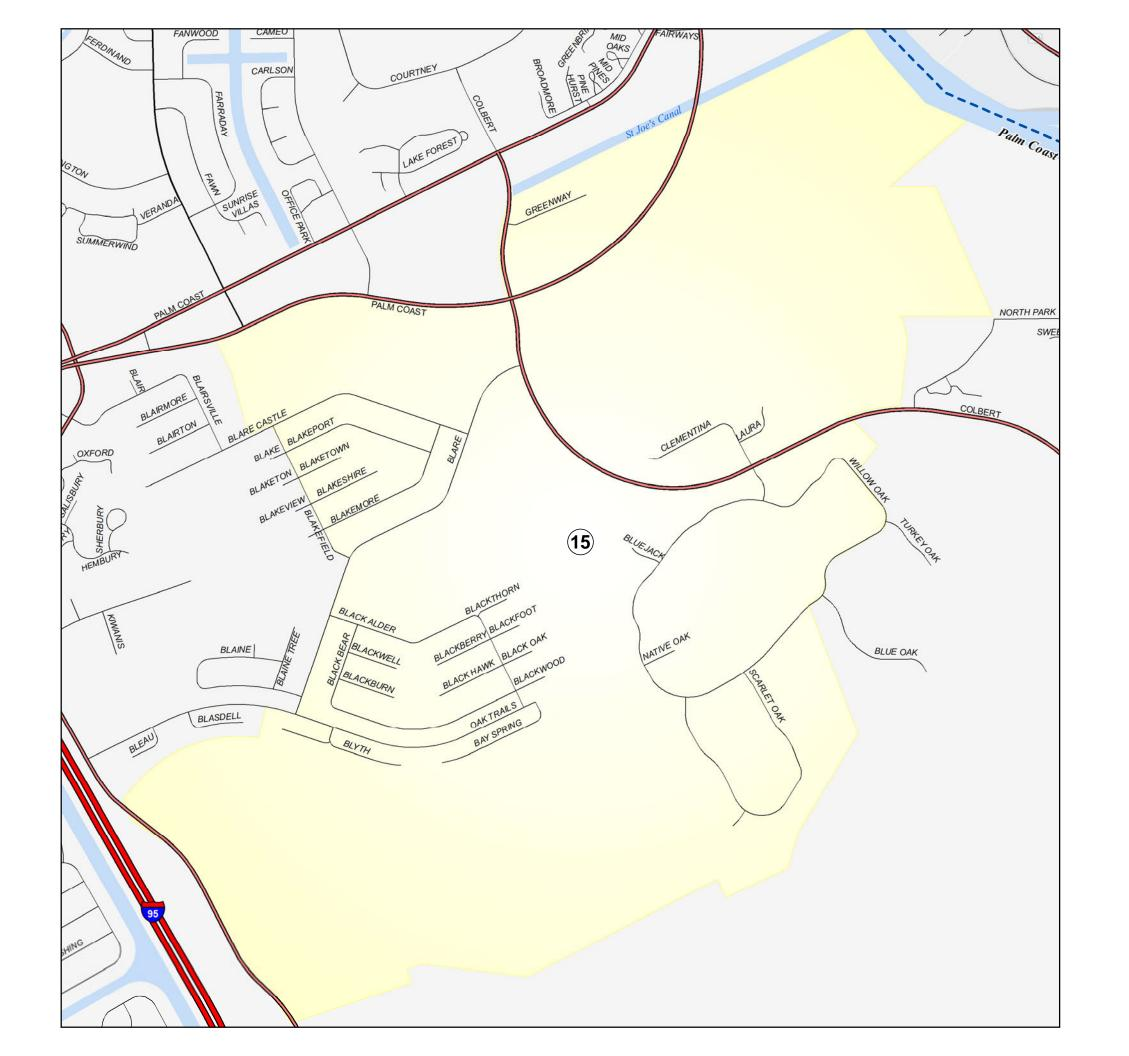
ZONE 14, PAGE 1



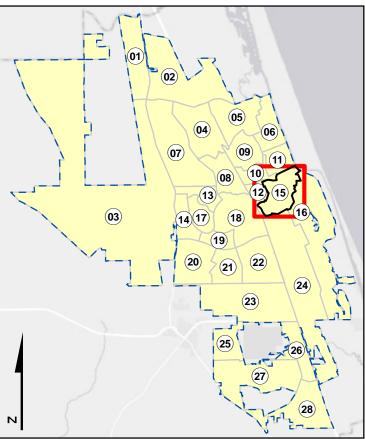





ZONE 14, PAGE 1



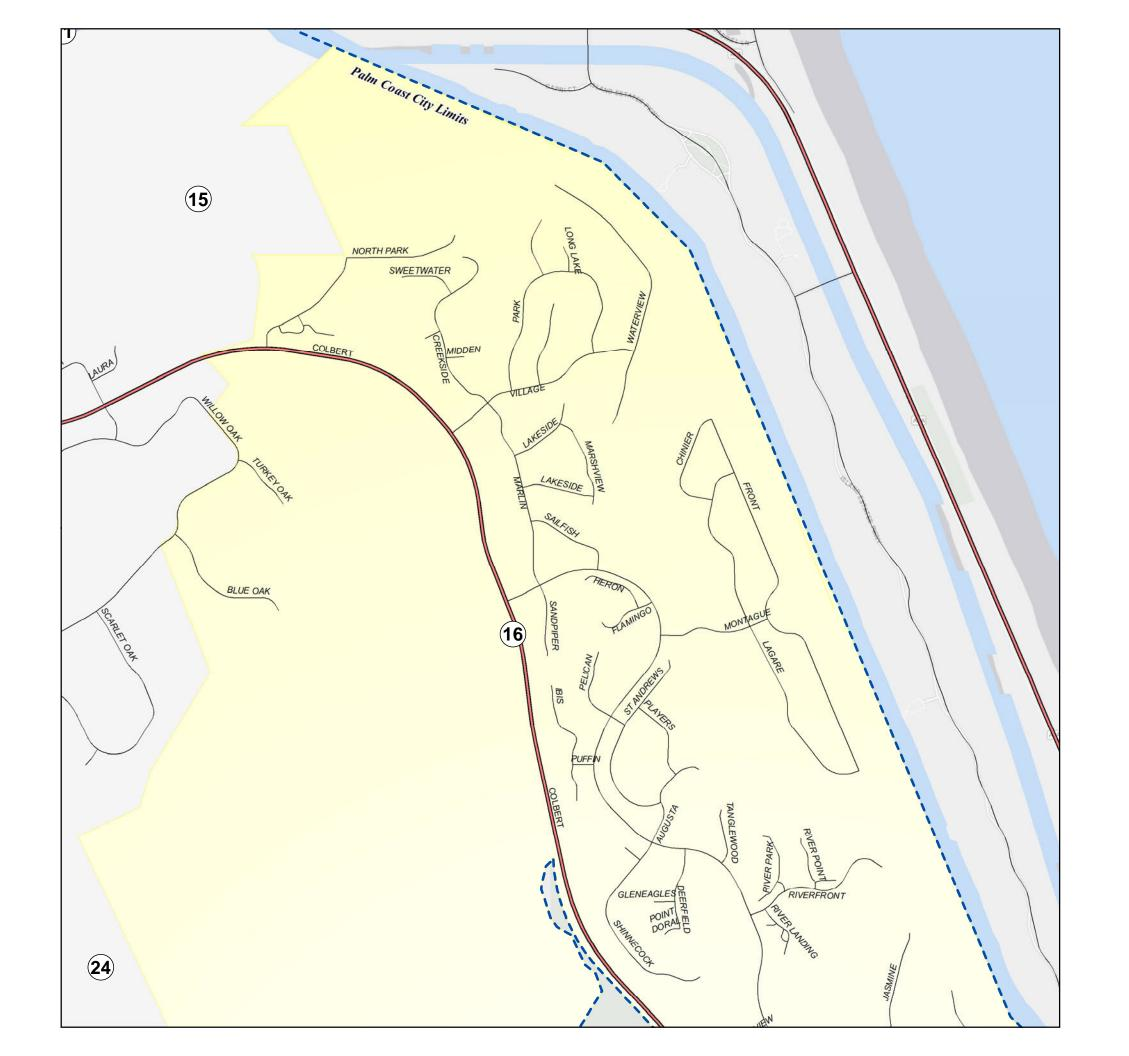
ZONE 15, PAGE 1



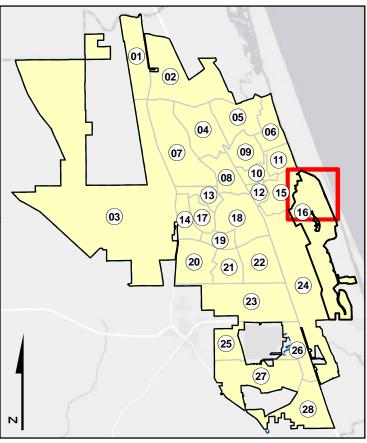


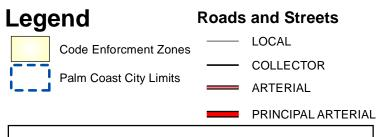


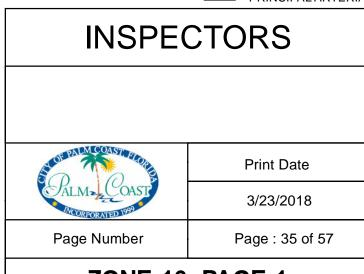
ZONE 15, PAGE 1



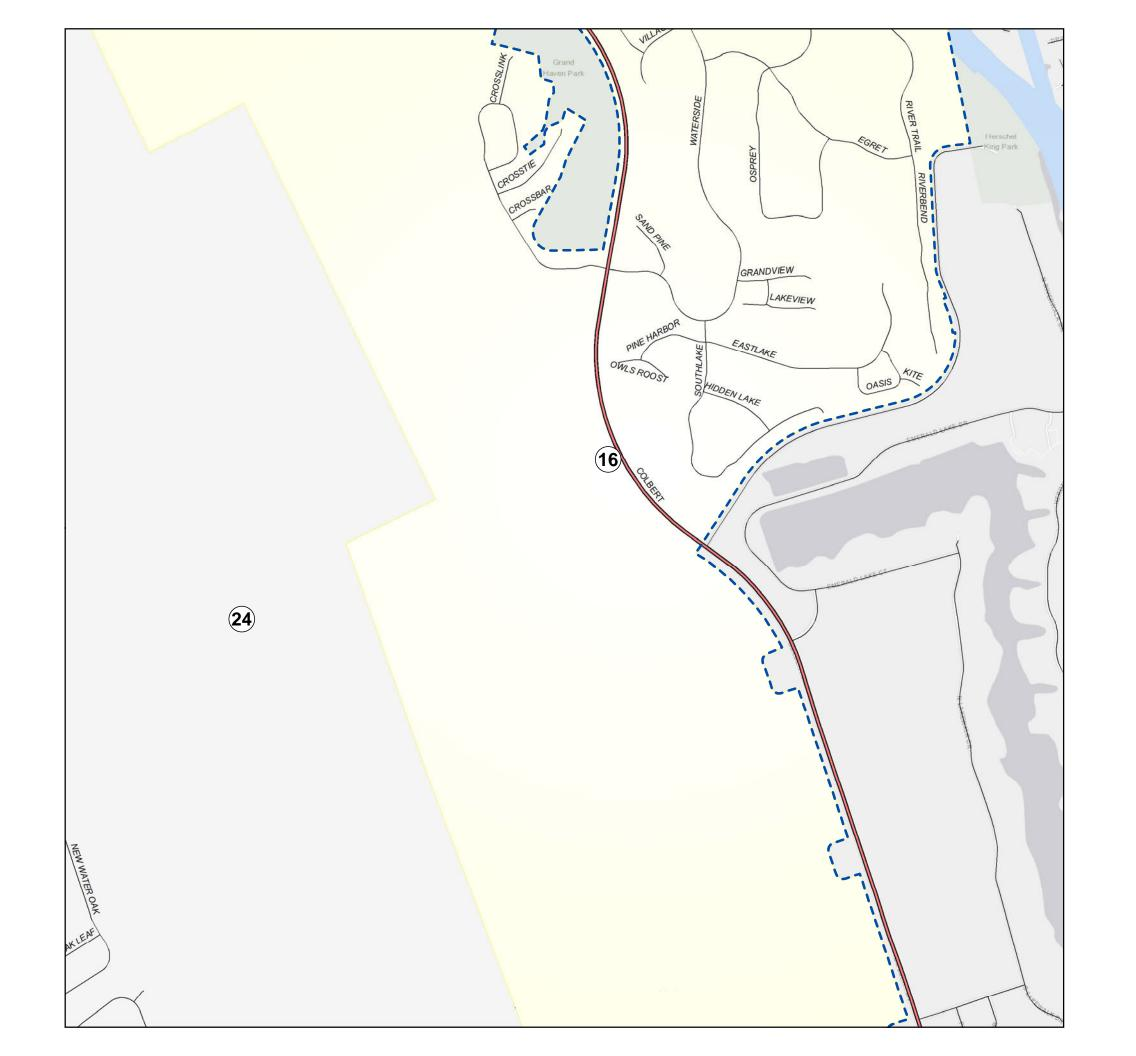
ZONE 16, PAGE 1



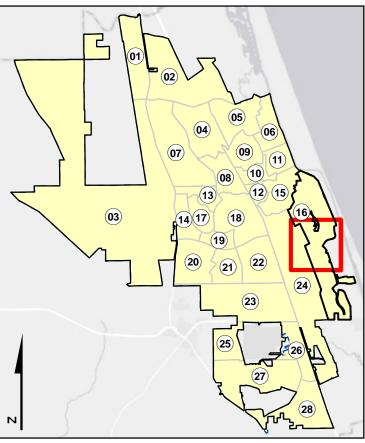




ZONE 16, PAGE 1



ZONE 16, PAGE 2



Roads and Streets

LOCAL

COLLECTOR

PRINCIPAL ARTERIAL

ARTERIAL



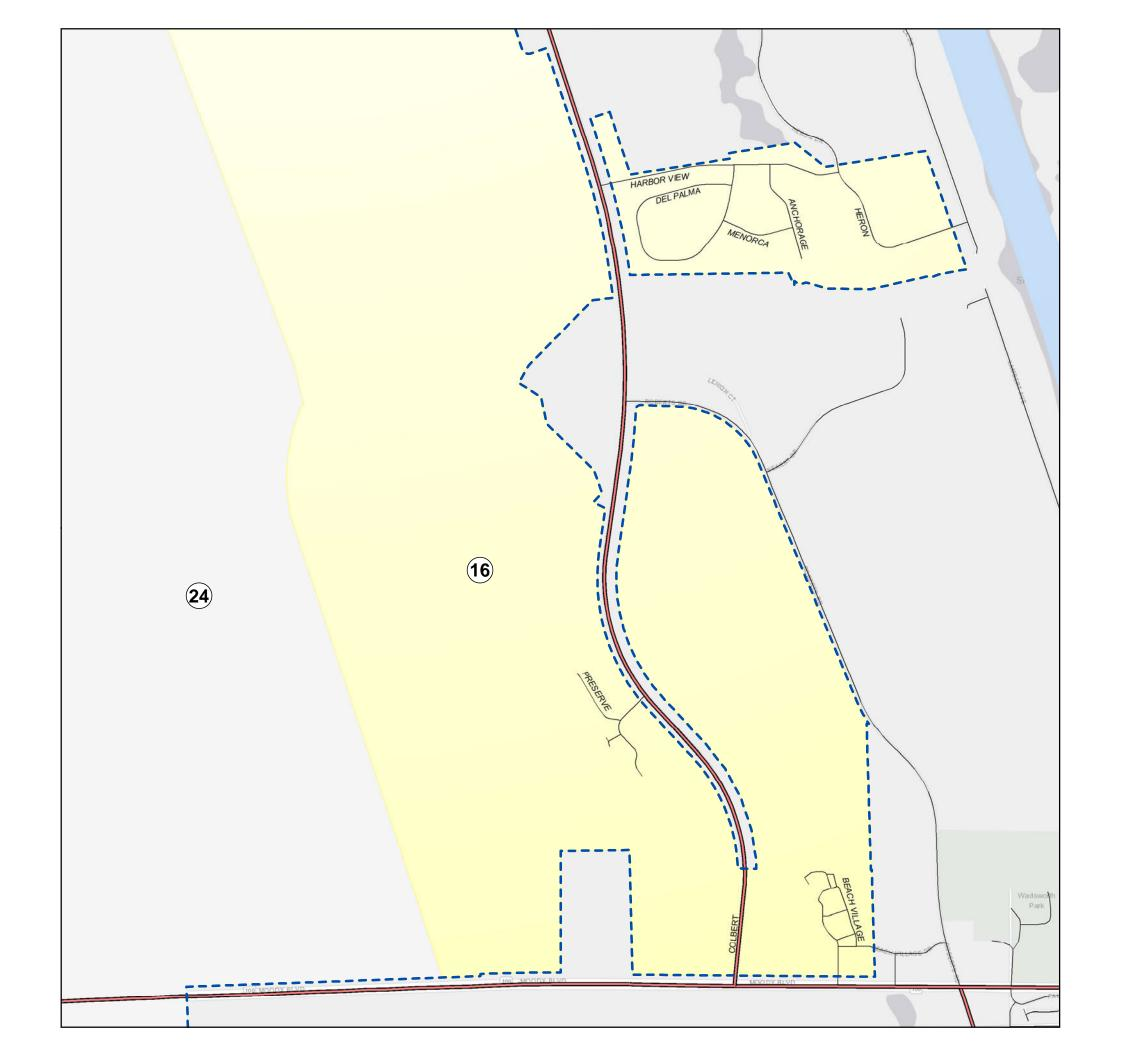
Code Enforcment Zones

Palm Coast City Limits

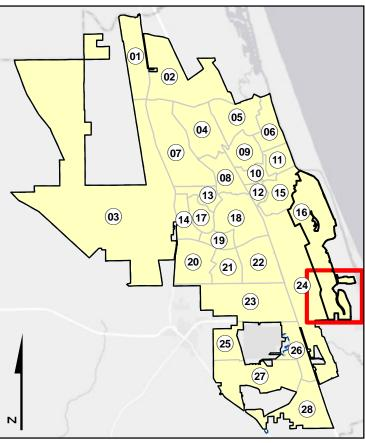
Legend

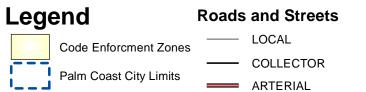
PALM COAST	Print Date
	3/23/2018
Page Number	Page : 36 of 57

ZONE 16, PAGE 2



ZONE 16, PAGE 3



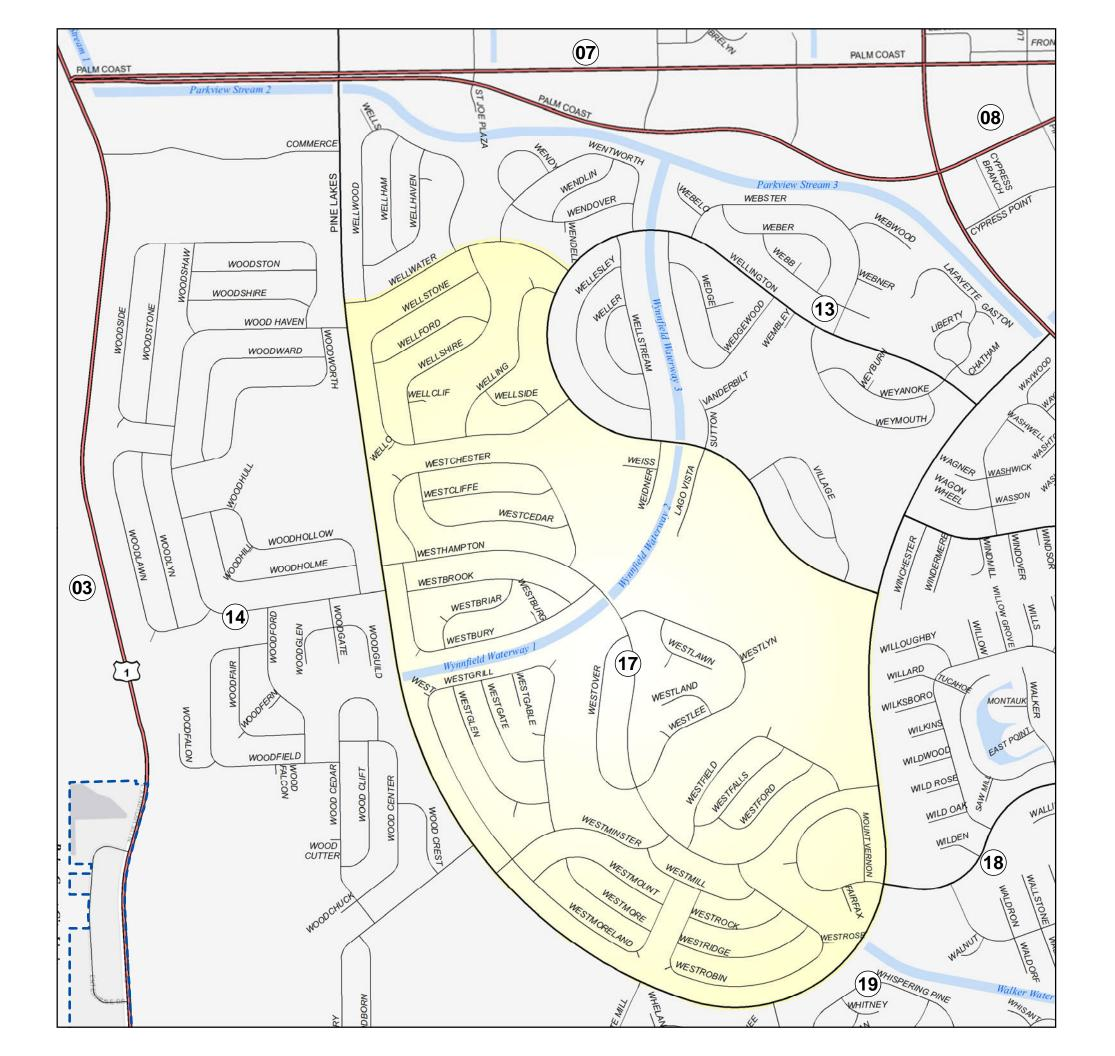


INSPECTORS

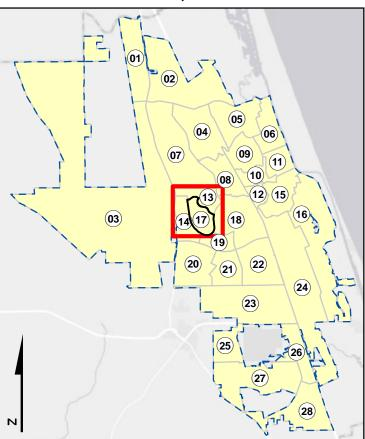
PRINCIPAL ARTERIAL

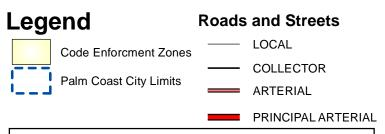
Print Date 3/23/2018 Page Number Page : 37 of 57

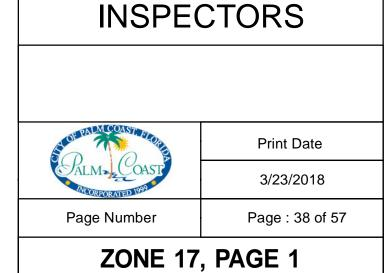
ZONE 16, PAGE 3

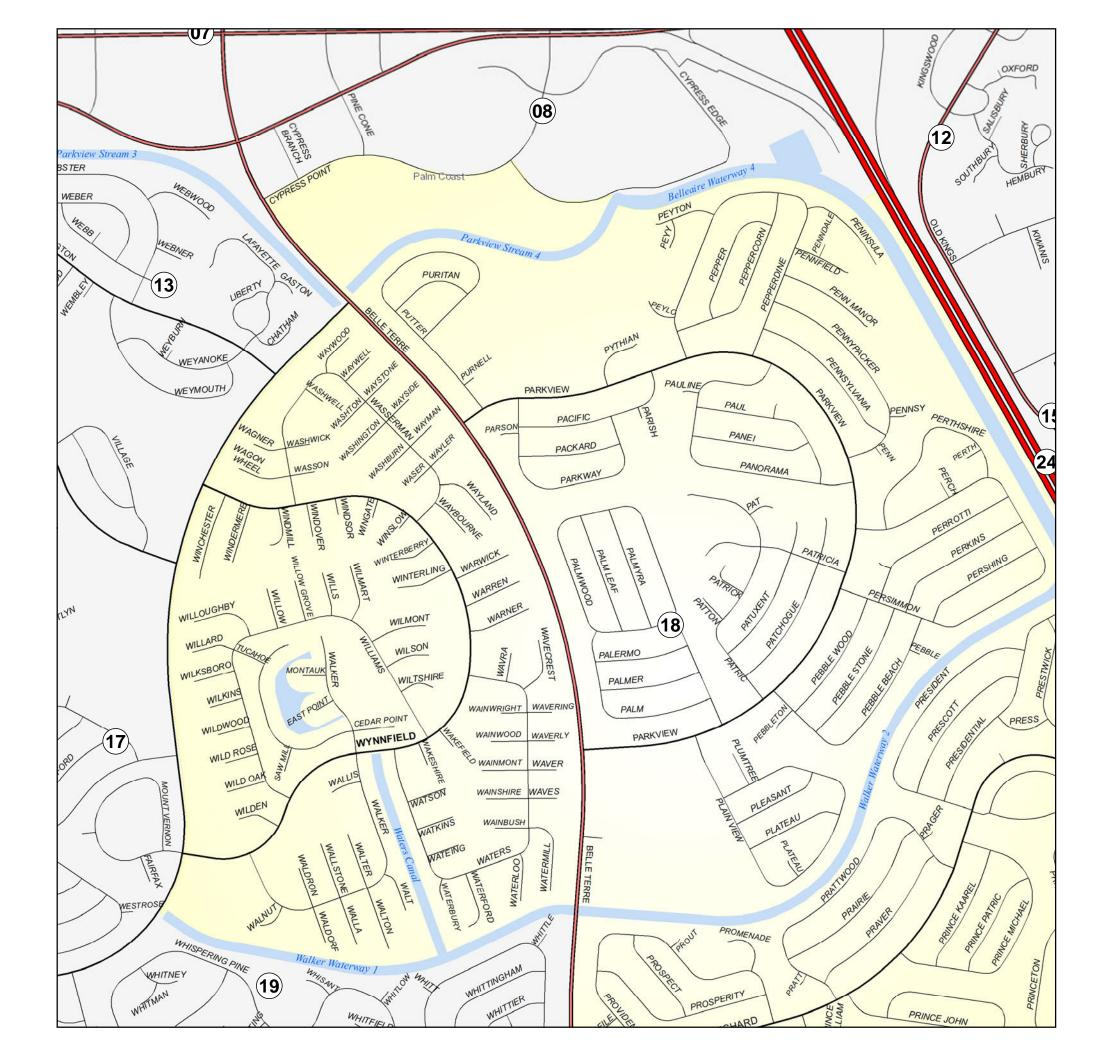


ZONE 17, PAGE 1

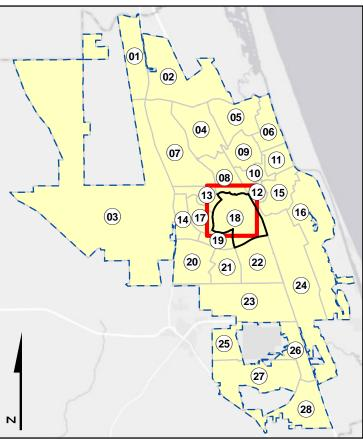









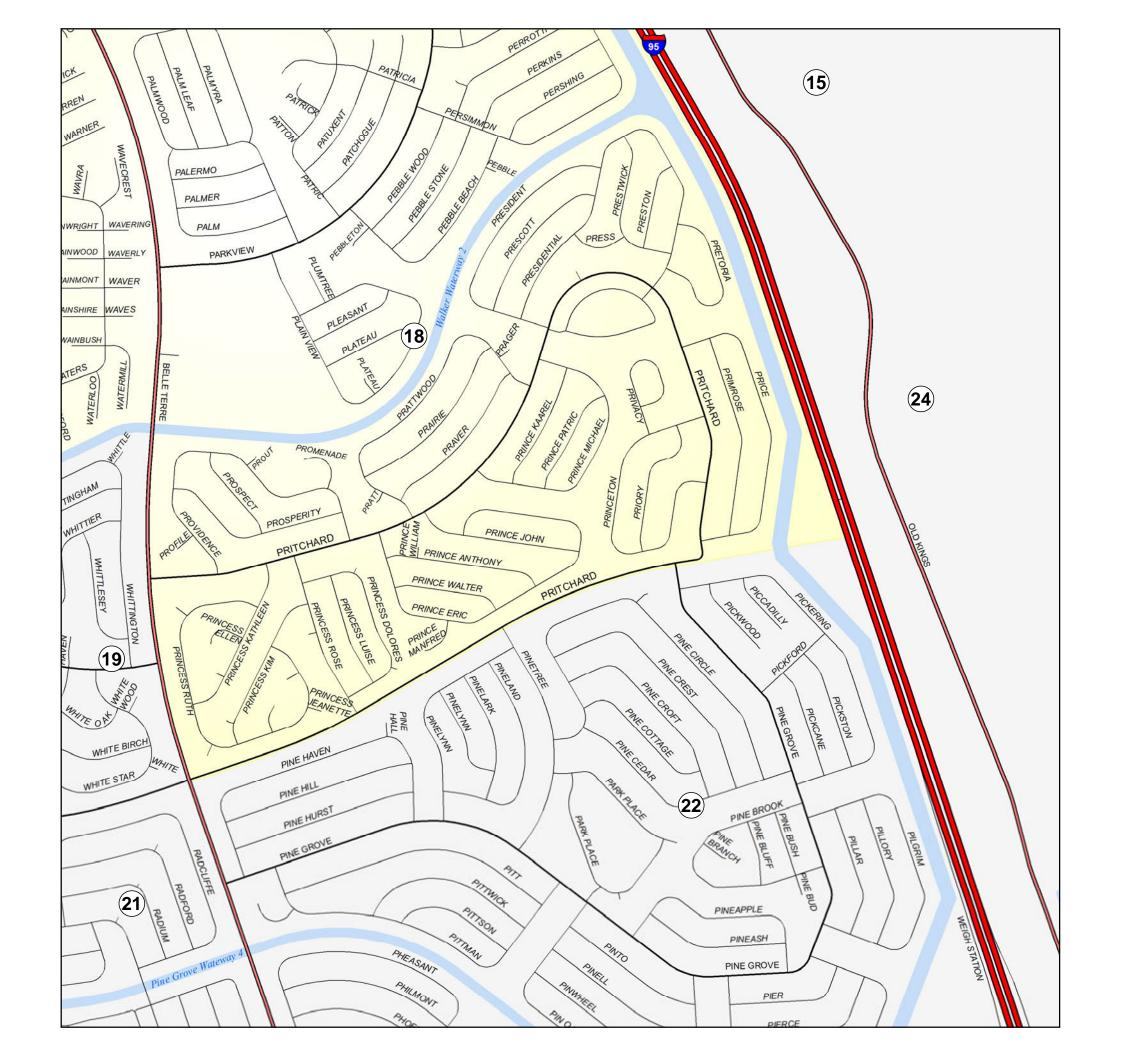
ZONE 18, PAGE 1



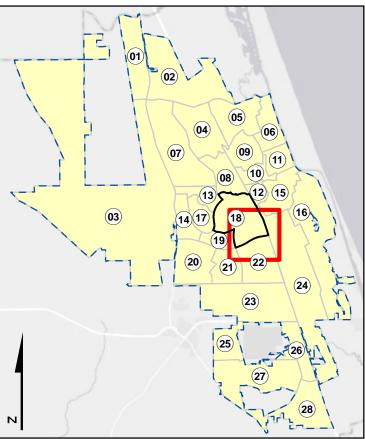


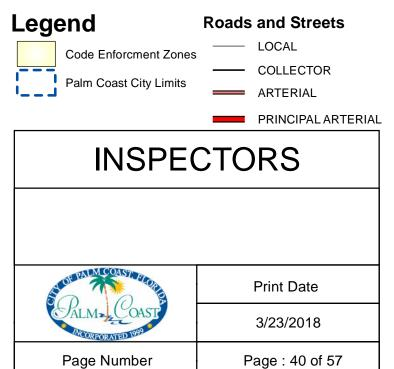


ZONE 18, PAGE 1



ZONE 18, PAGE 2

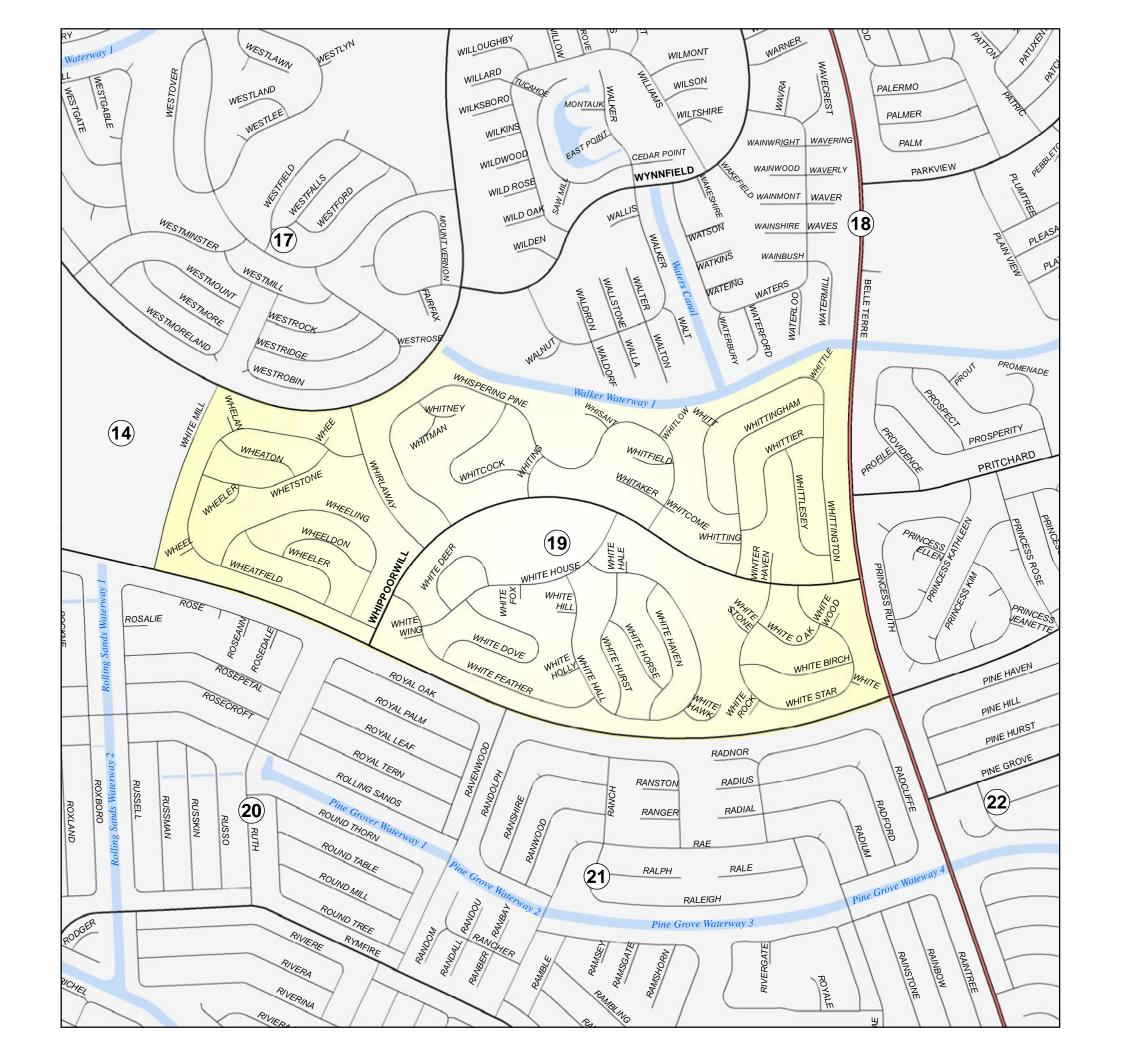




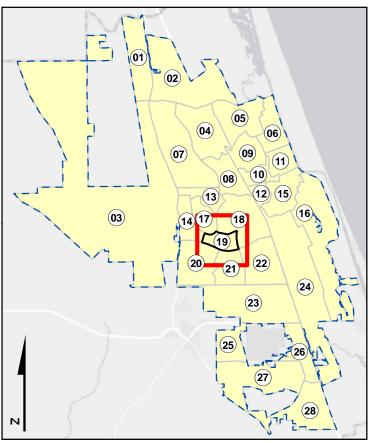
The City of Palm Coast prepares and uses this map/map data for its own purposes. This map/map data displays general boundaries and may not be appropriate for site specific uses. The City uses data believed to be accurate; however, a degree of error is inherent in all maps. This map/map data is distributed AS-IS without warranties of any kind, either expressed or implied including, but not limited to, warranties of suitability to a particular purpose or use. This map/map data is intended for use only at the published scale. Detailed on-the-ground surveys and historical analyses of sites may differ substantially from this map/map data.

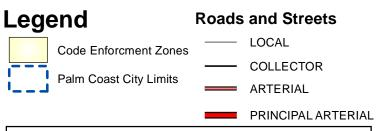
ZONE 18, PAGE 2

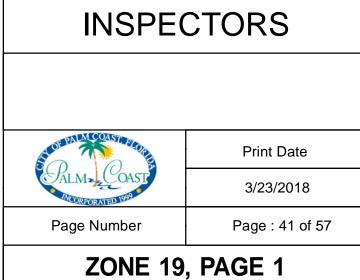
Page Number



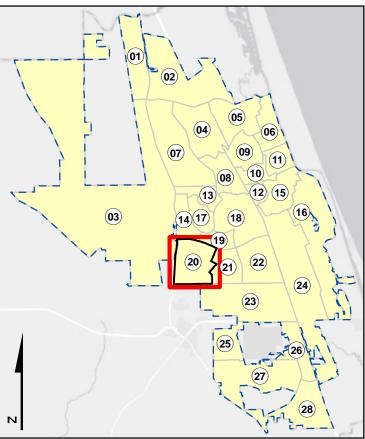
ZONE 19, PAGE 1

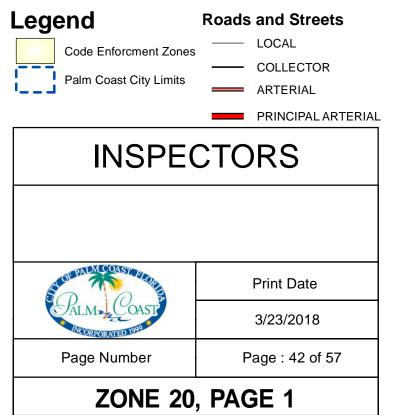


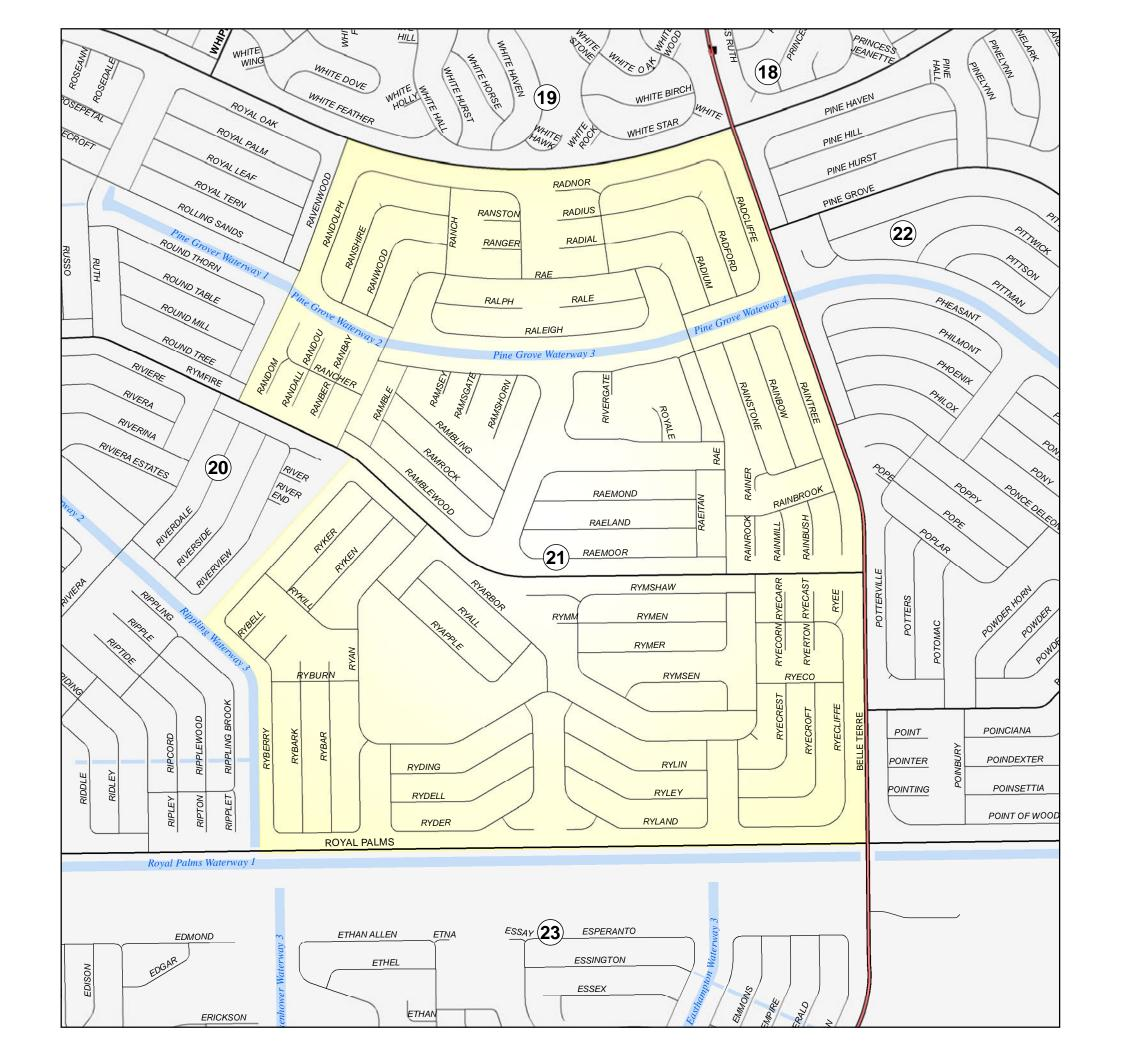


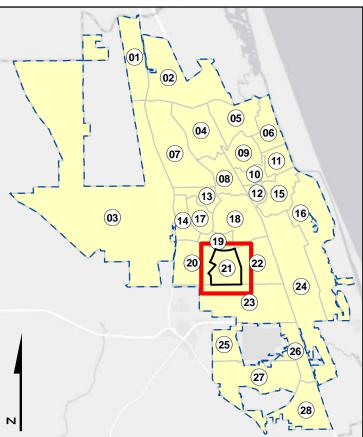


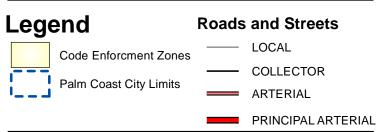








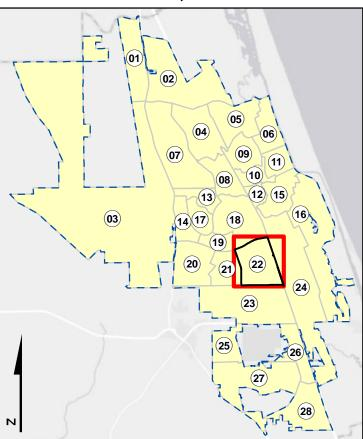




INSPECTORS

Print Date 3/23/2018 Page Number Page: 43 of 57 ZONE 21, PAGE 1



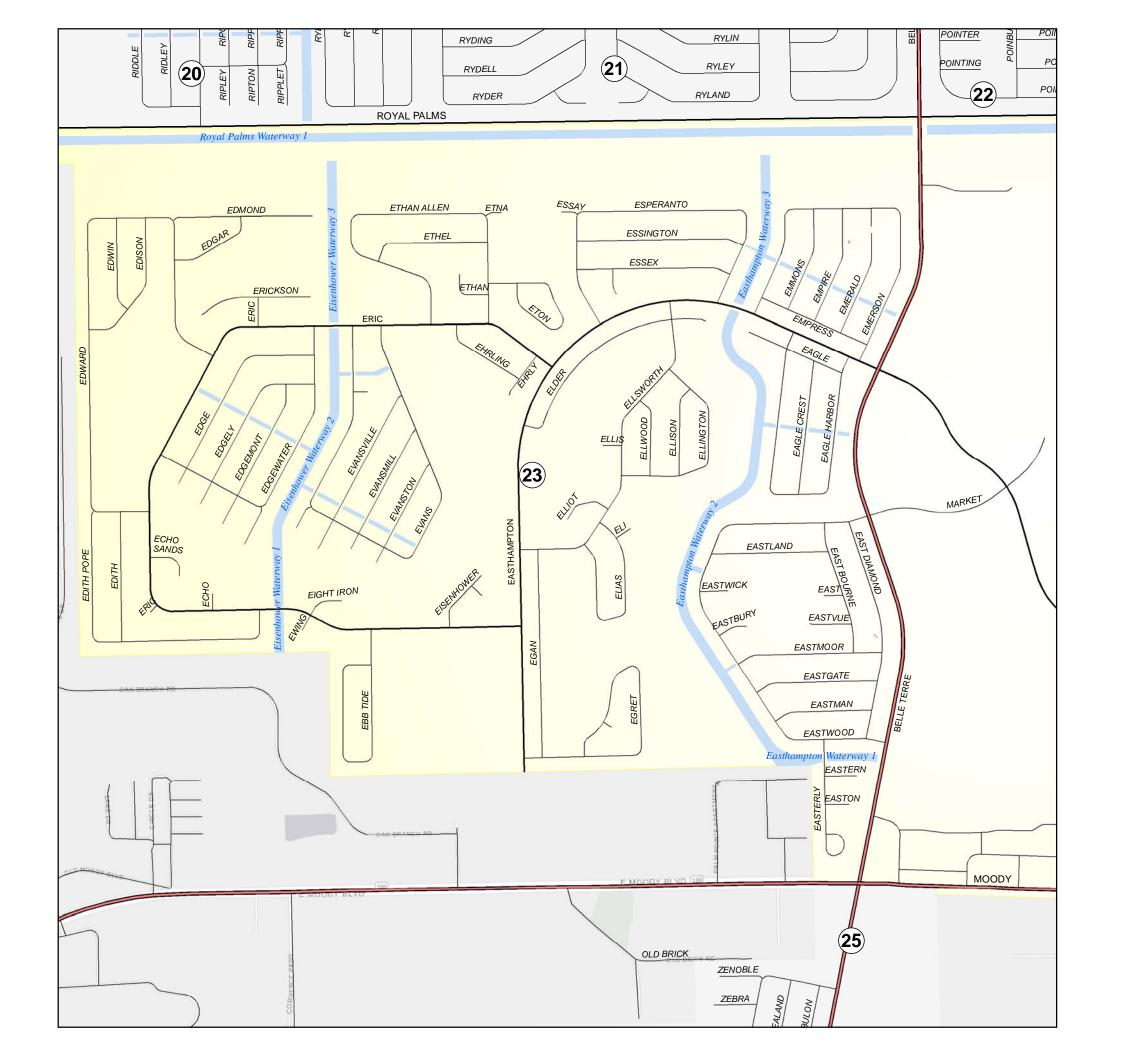


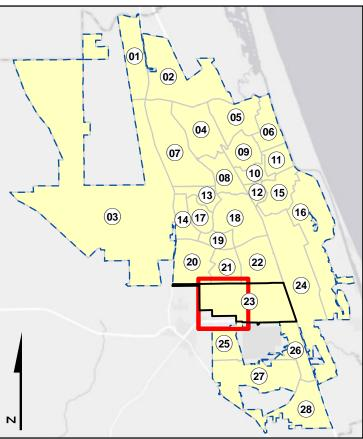


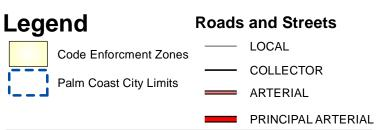
Page Number Page : 44 of 57


Print Date

ZONE 22, PAGE 1

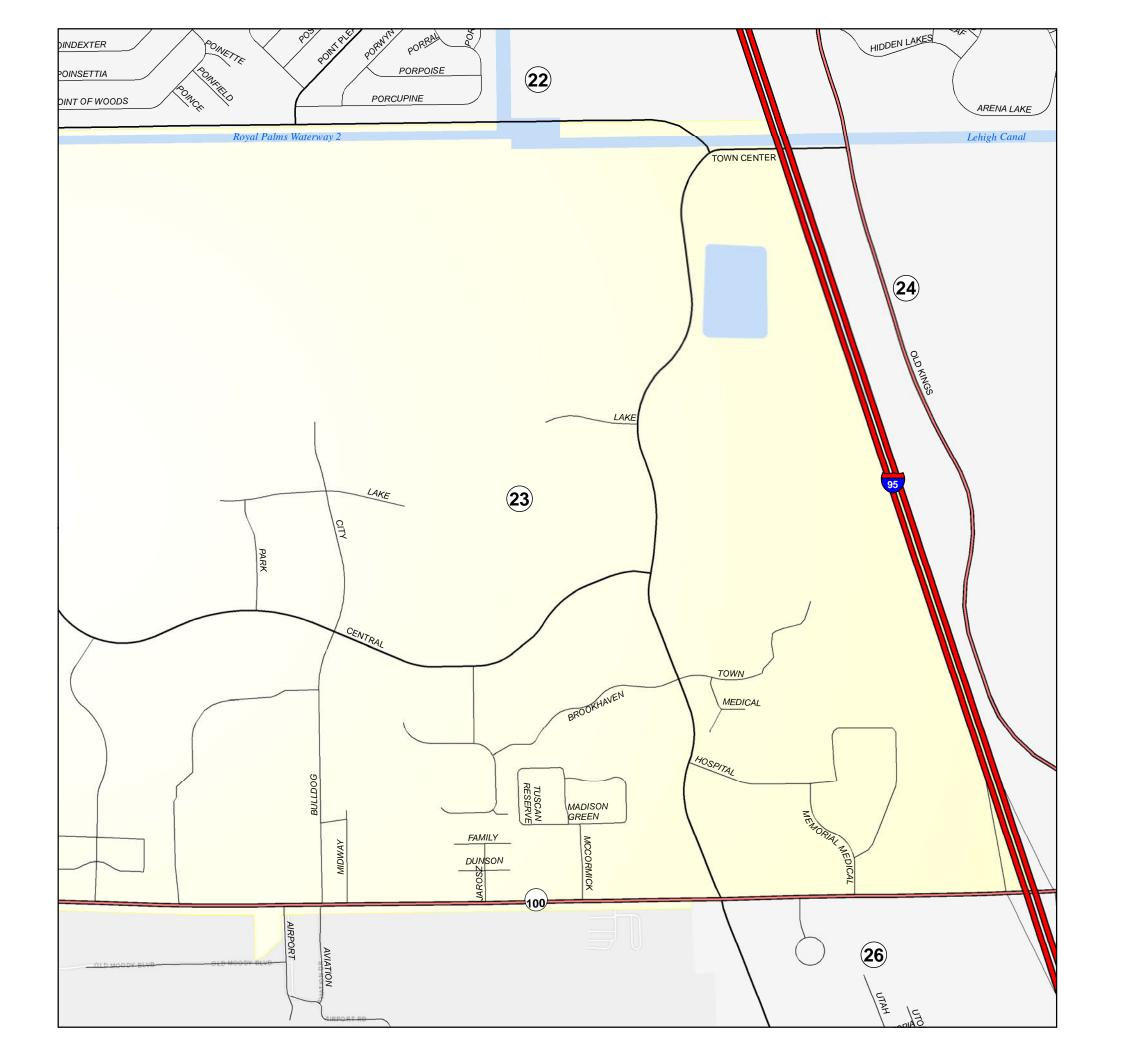


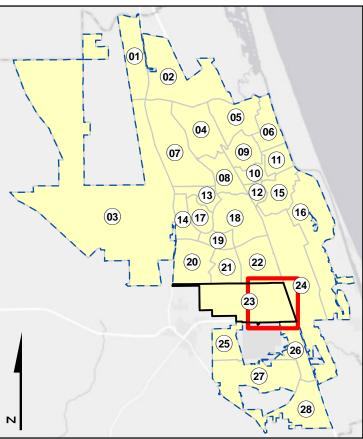


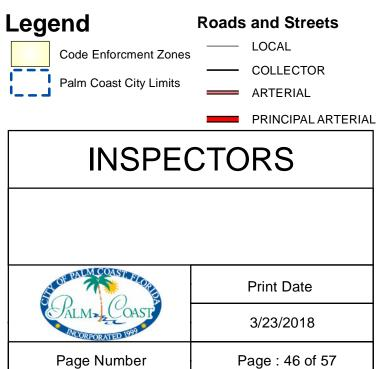




ZONE 23, PAGE 1

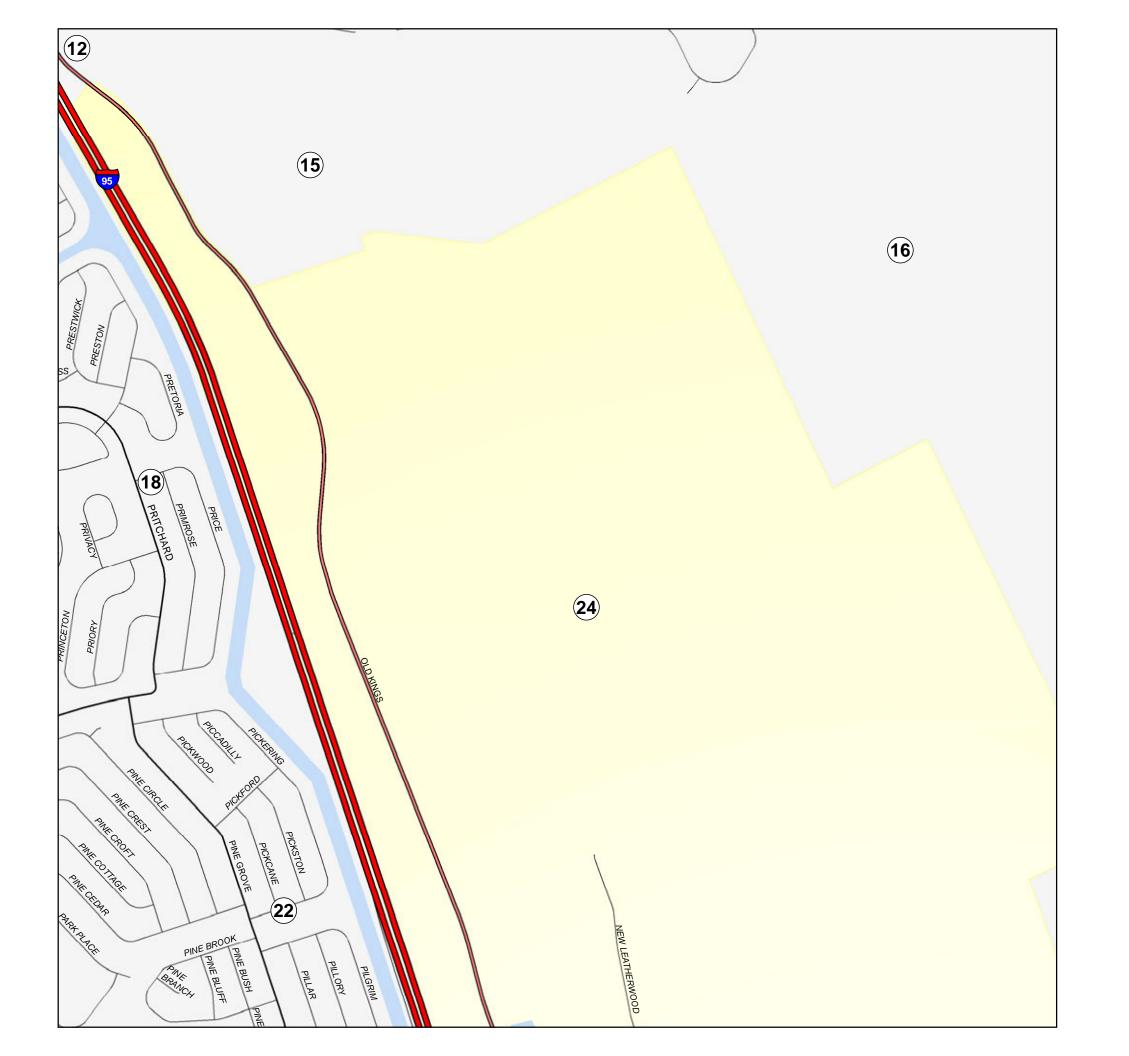


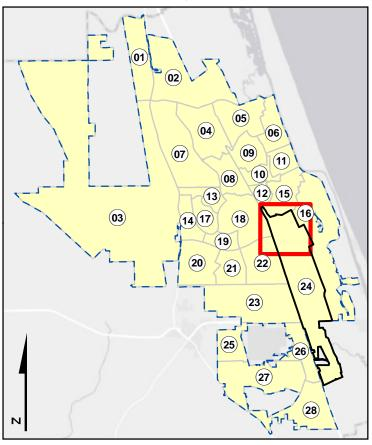




The City of Palm Coast prepares and uses this map/map data for its own purposes. This map/map data displays general boundaries and may not be appropriate for site specific uses. The City uses data believed to be accurate; however, a degree of error is inherent in all maps. This map/map data is distributed AS-IS without warranties of any kind, either expressed or implied including, but not limited to, warranties of suitability to a particular purpose or use. This map/map data is intended for use only at the published scale. Detailed on-the-ground surveys and historical analyses of sites may differ substantially from this map/map data.

ZONE 23, PAGE 2







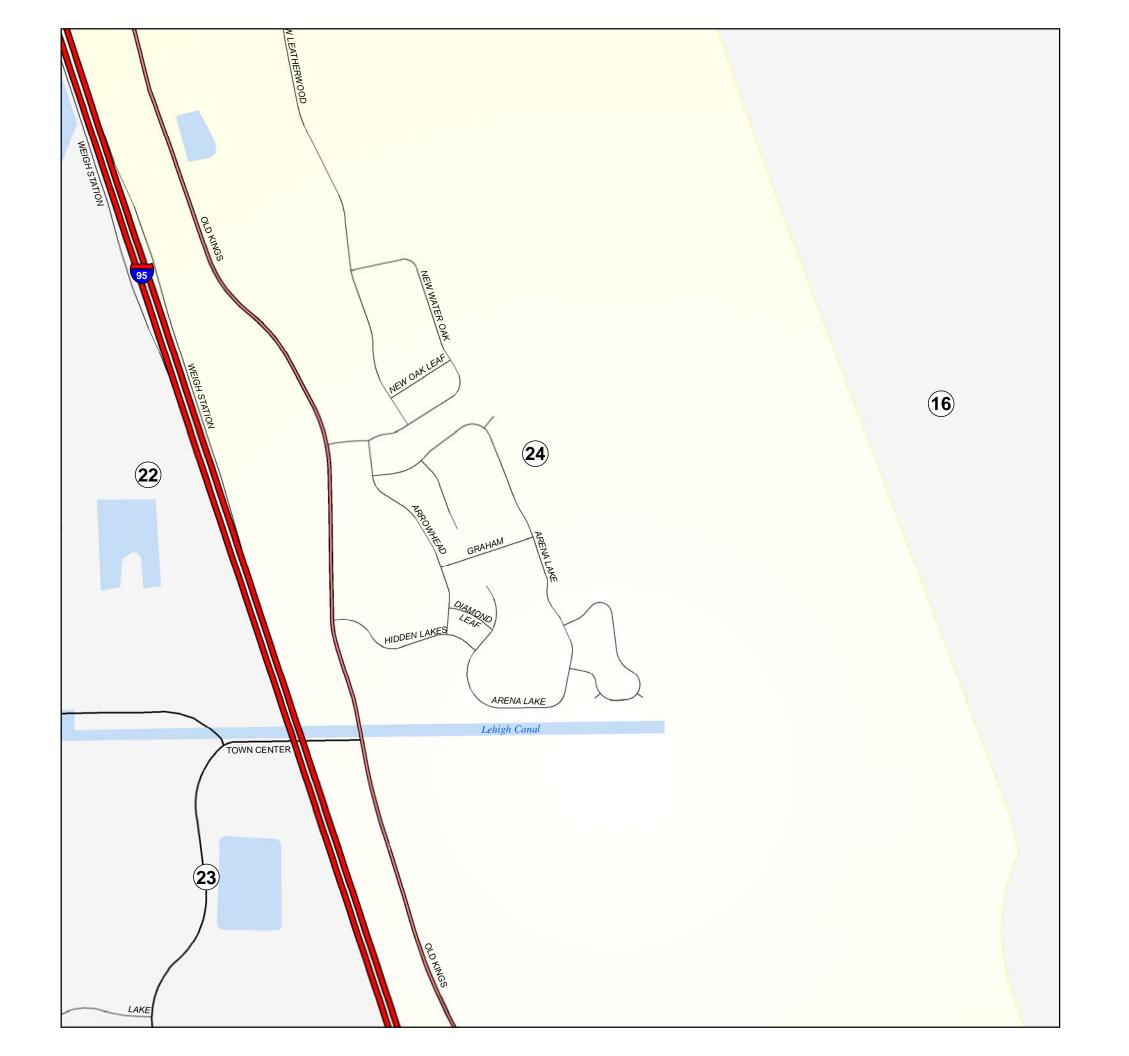


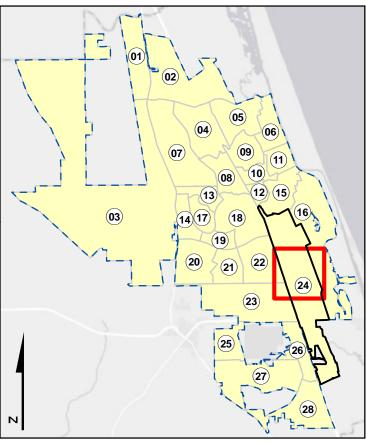
PRINCIPAL ARTERIAL

INSPECTORS

PALM COAST	Print Date
	3/23/2018
Page Number	Page : 47 of 57

ZONE 24, PAGE 1







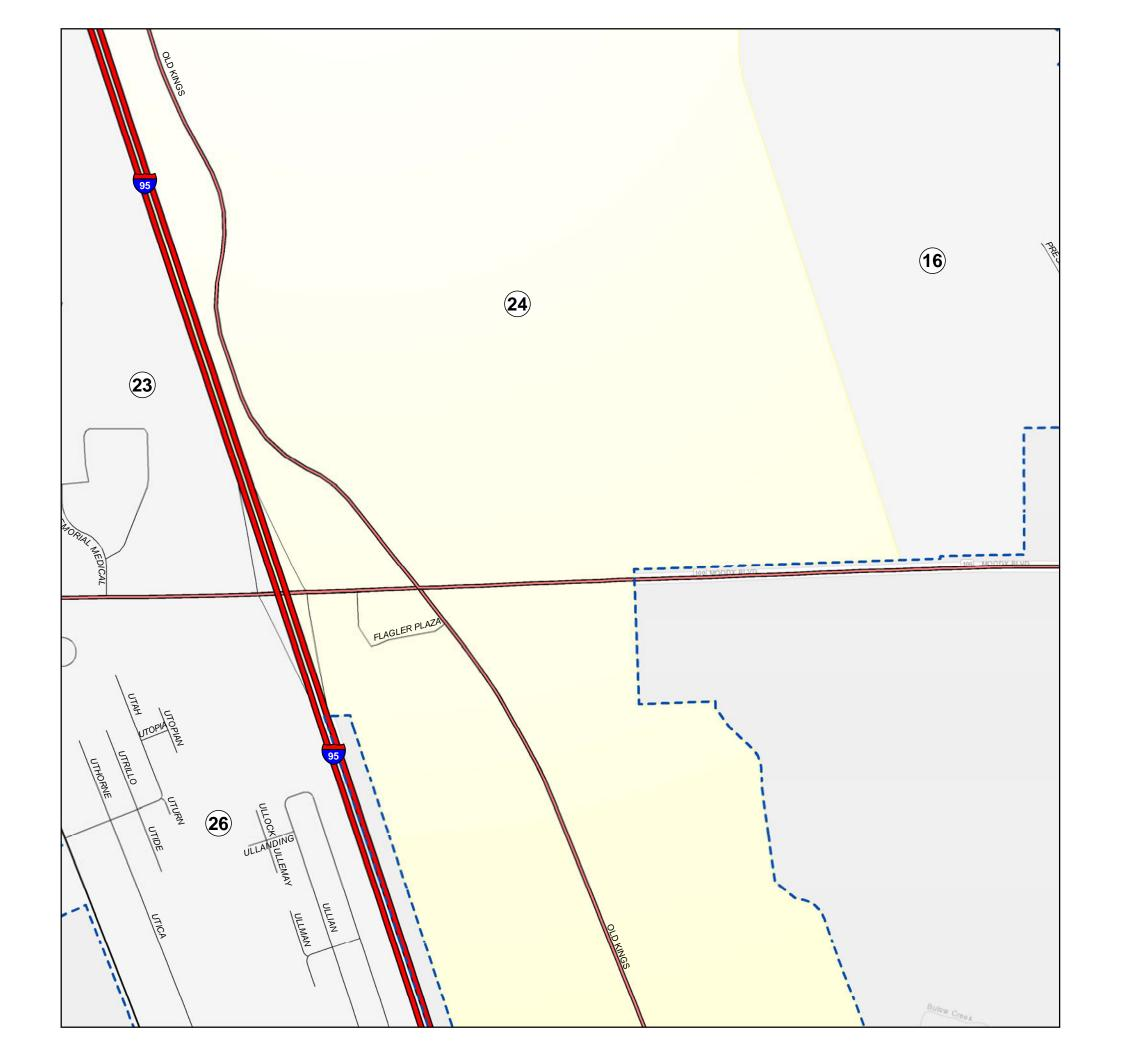


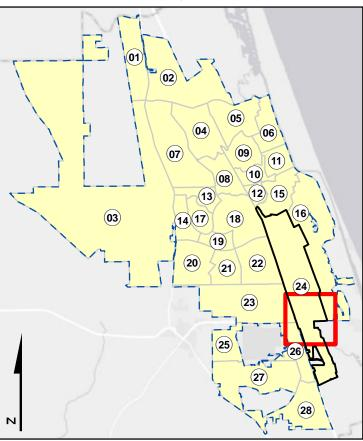
PRINCIPAL ARTERIAL

INSPECTORS


PALM- COAST	Print Date
	3/23/2018
Page Number	Page : 48 of 57

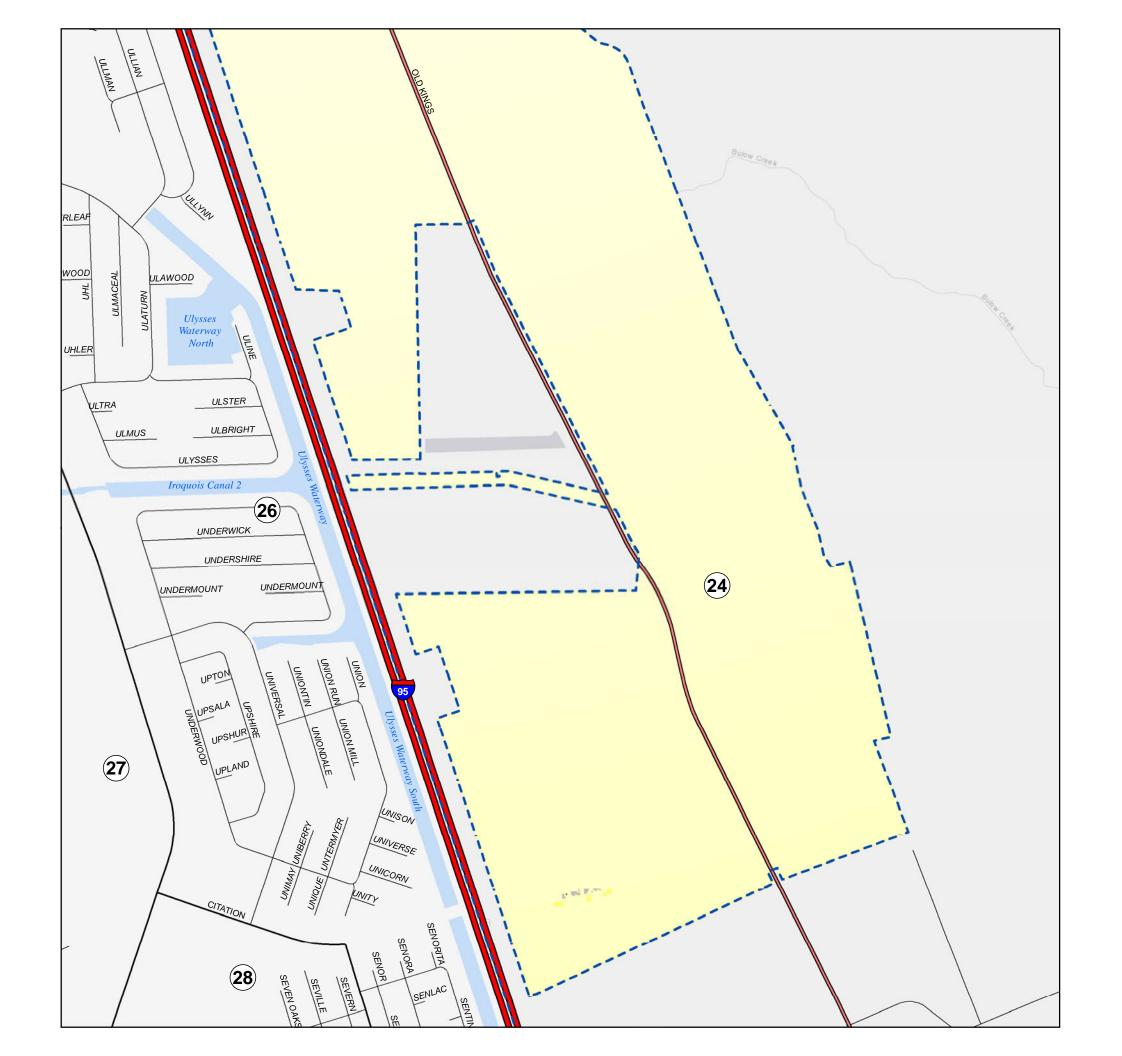
ZONE 24, PAGE 2

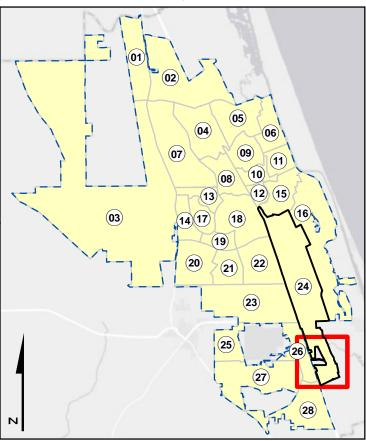


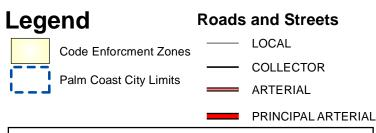


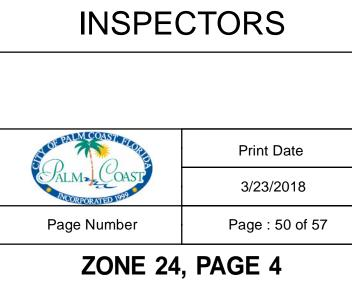


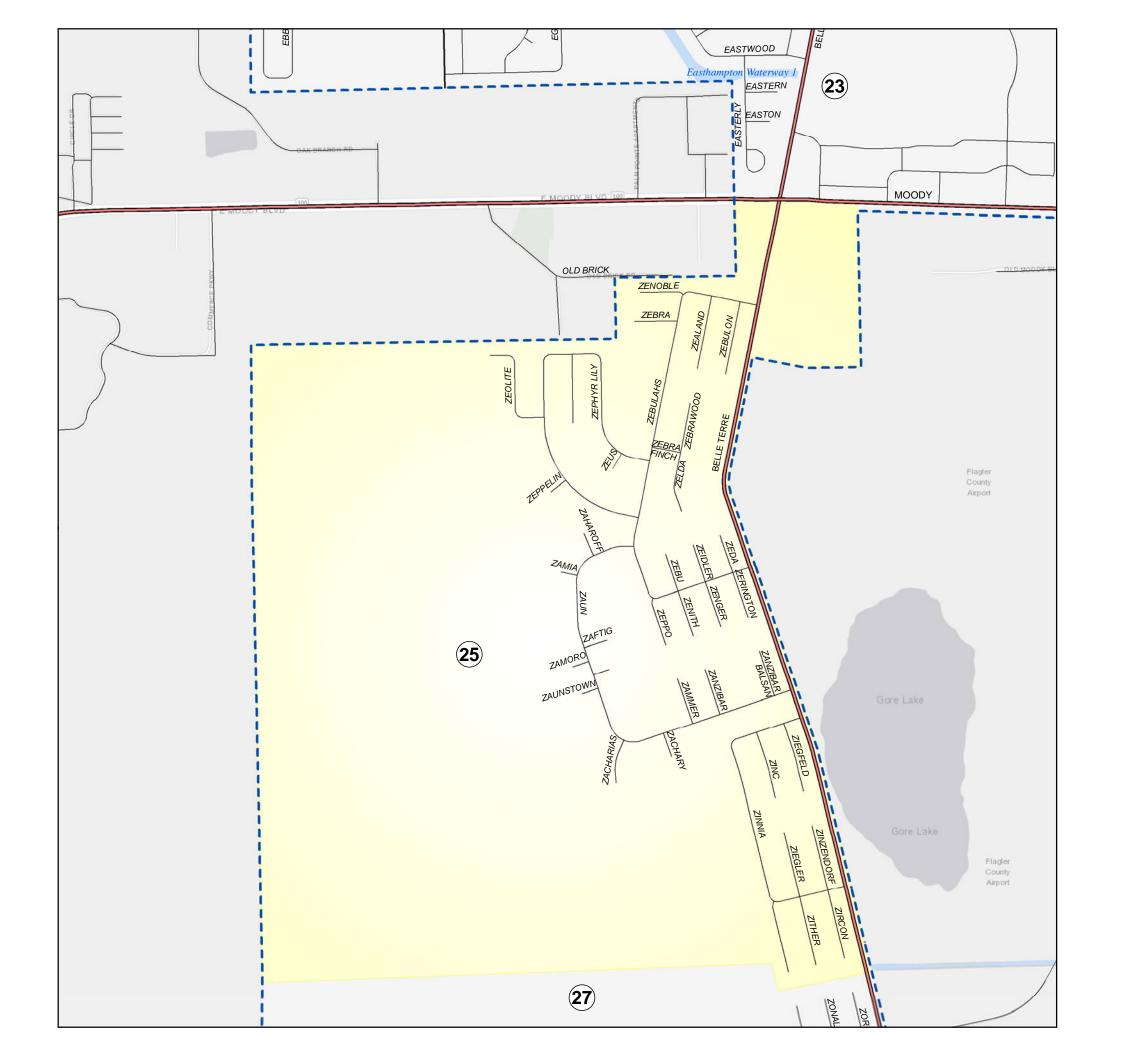


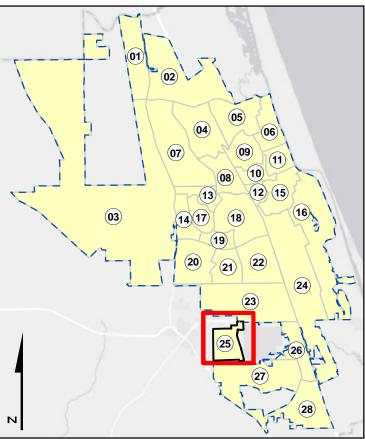


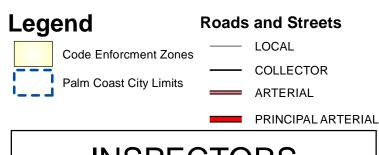







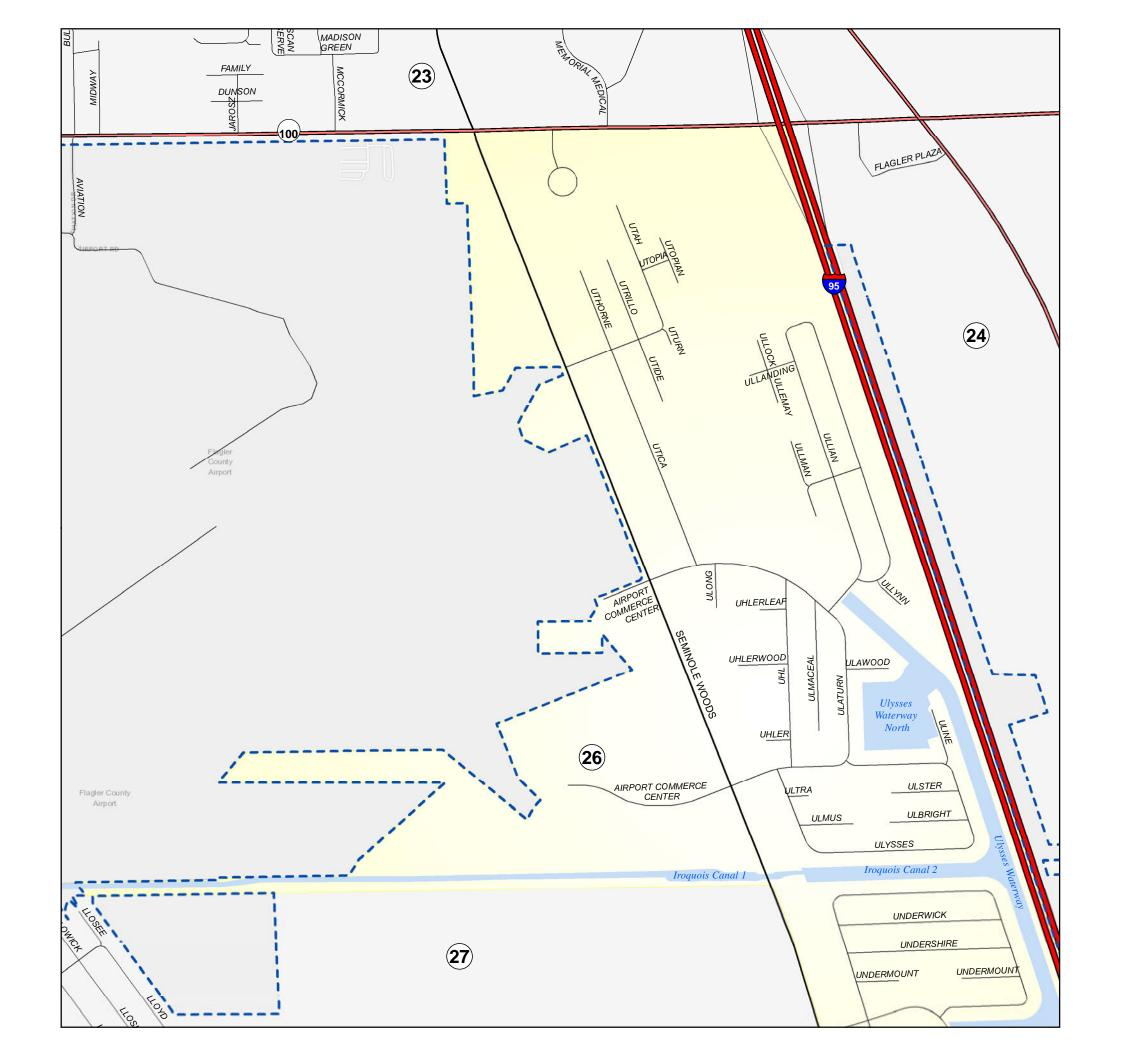


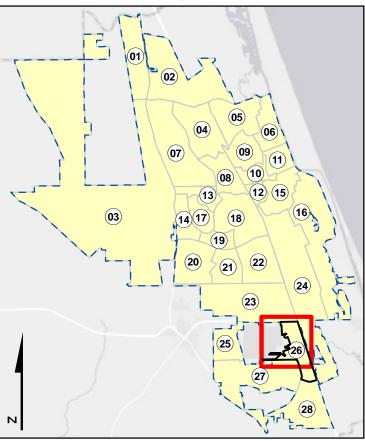


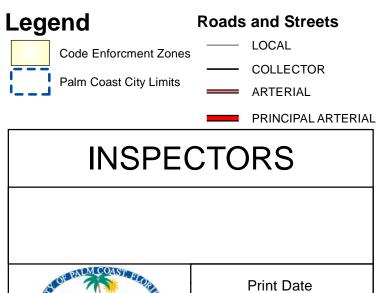




ZONE 25, PAGE 1





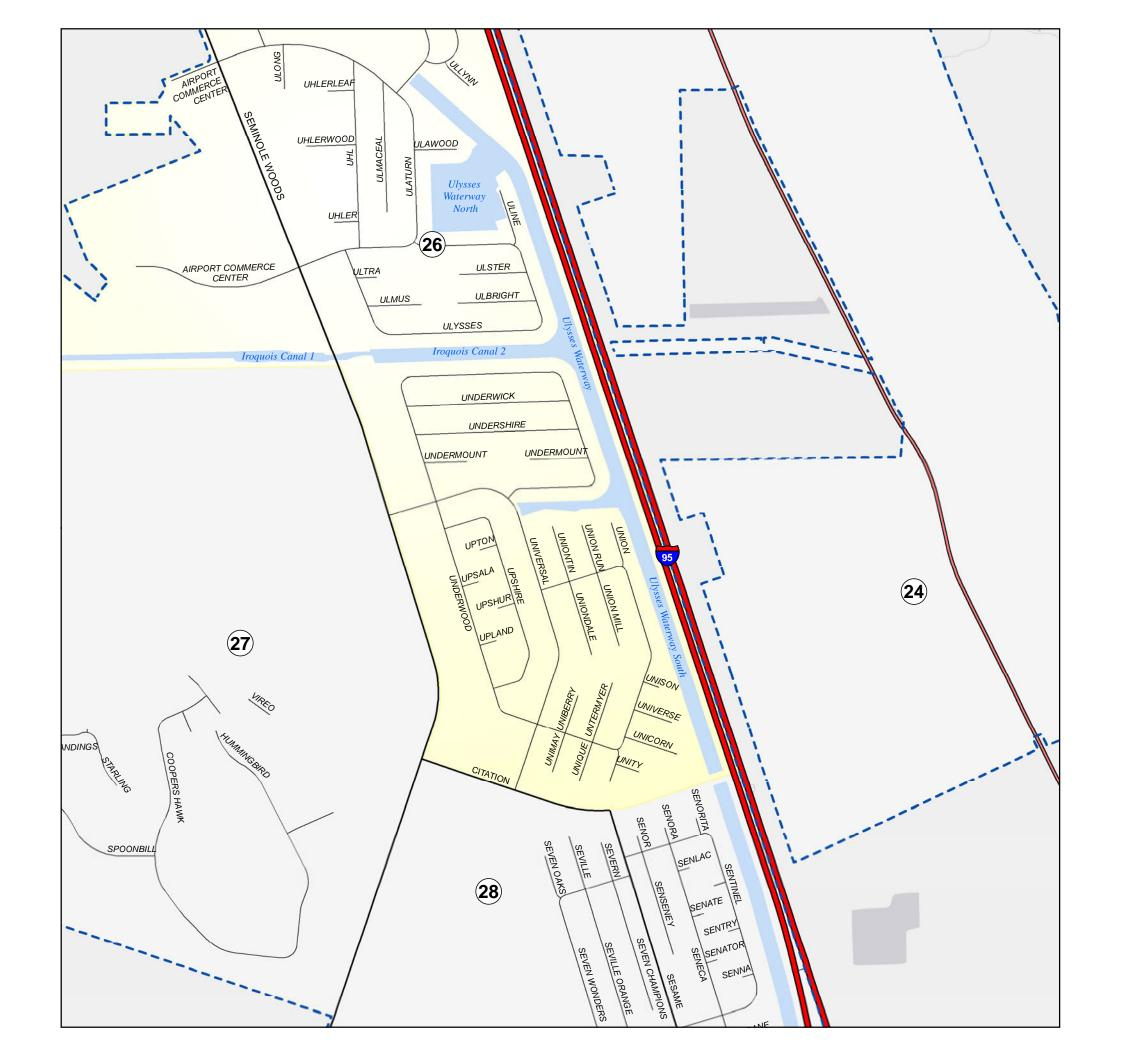


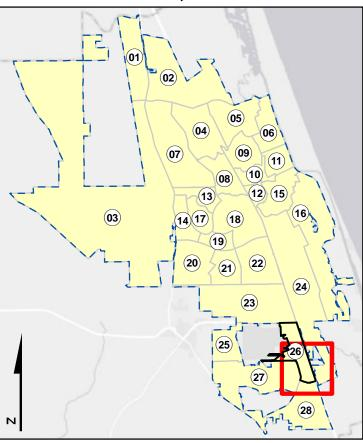
ZONE 26, PAGE 1

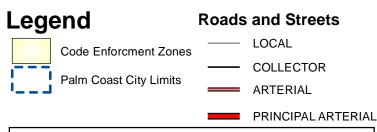
Page Number

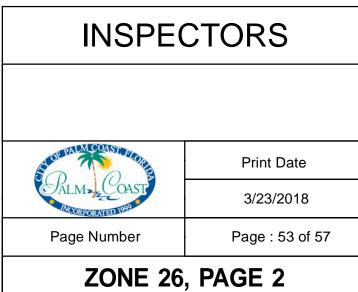
3/23/2018

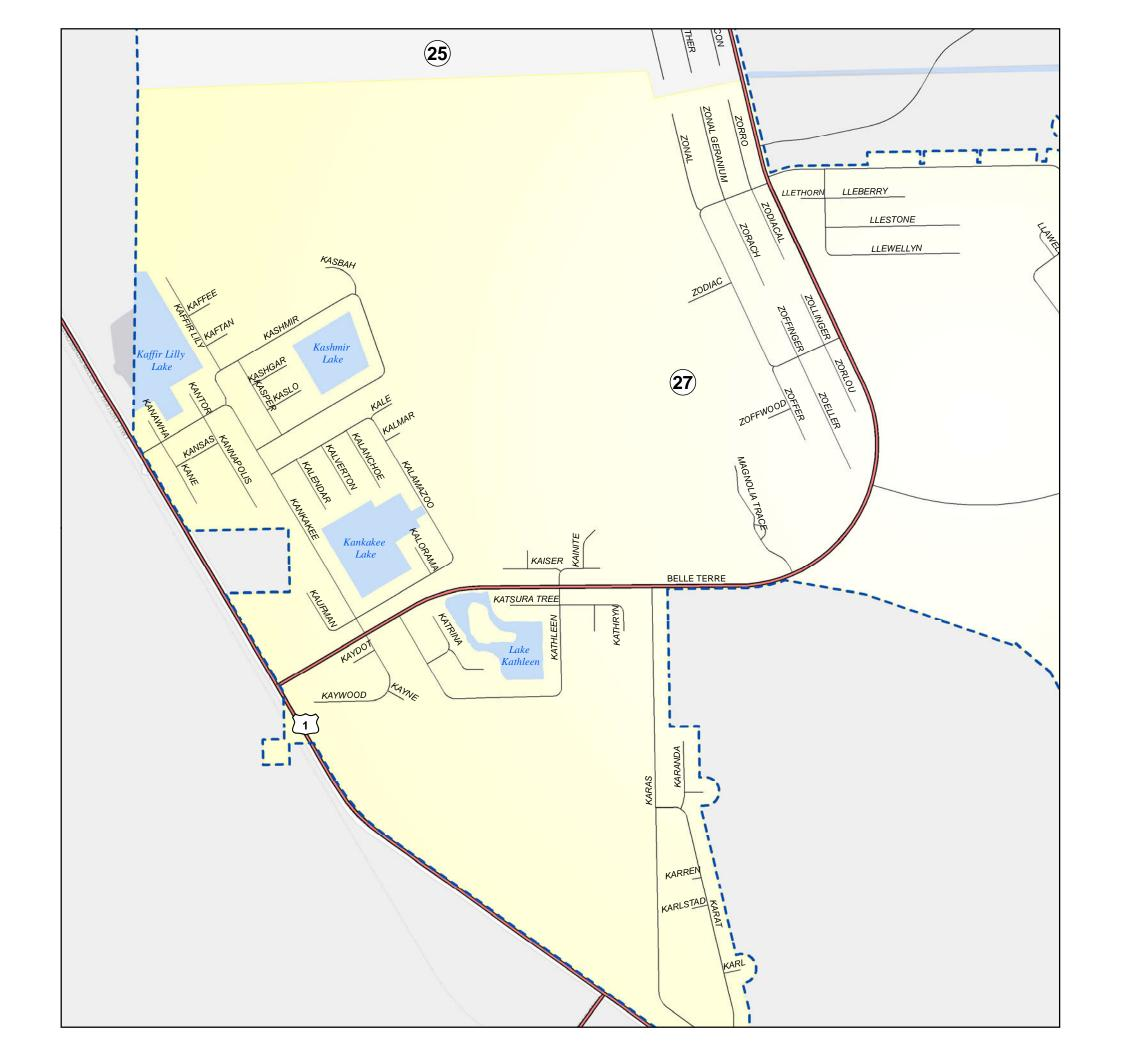
Page: 52 of 57

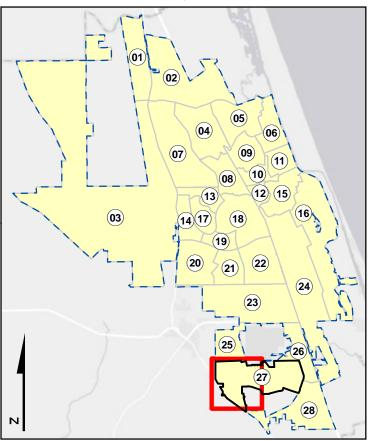


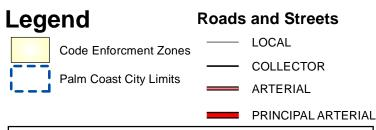


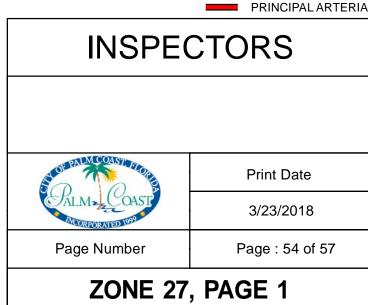


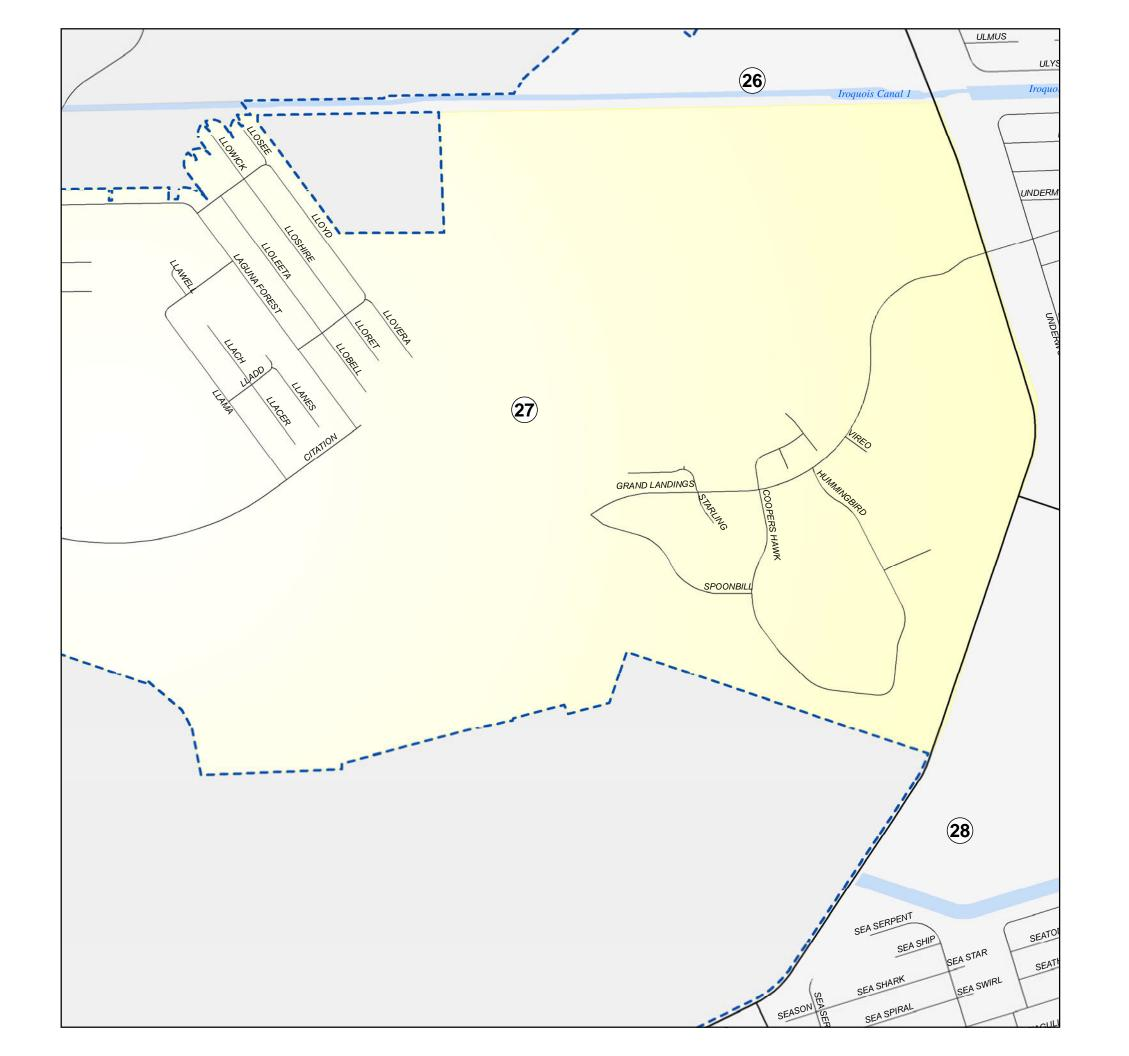


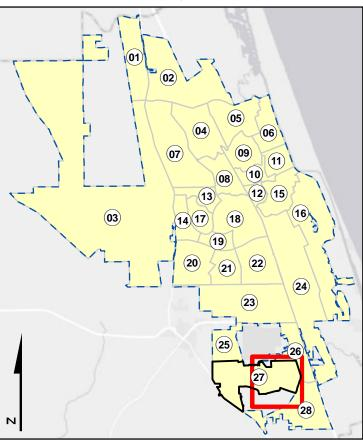




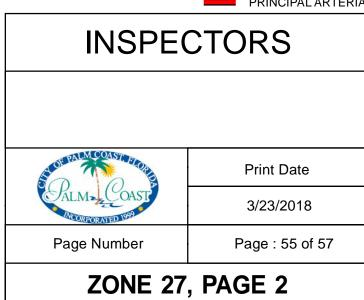




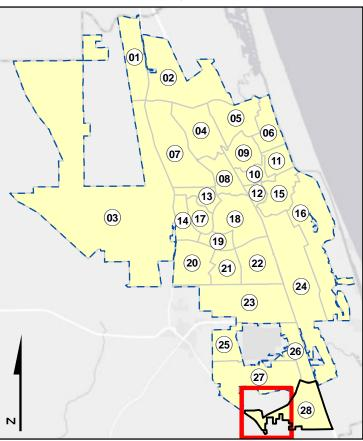










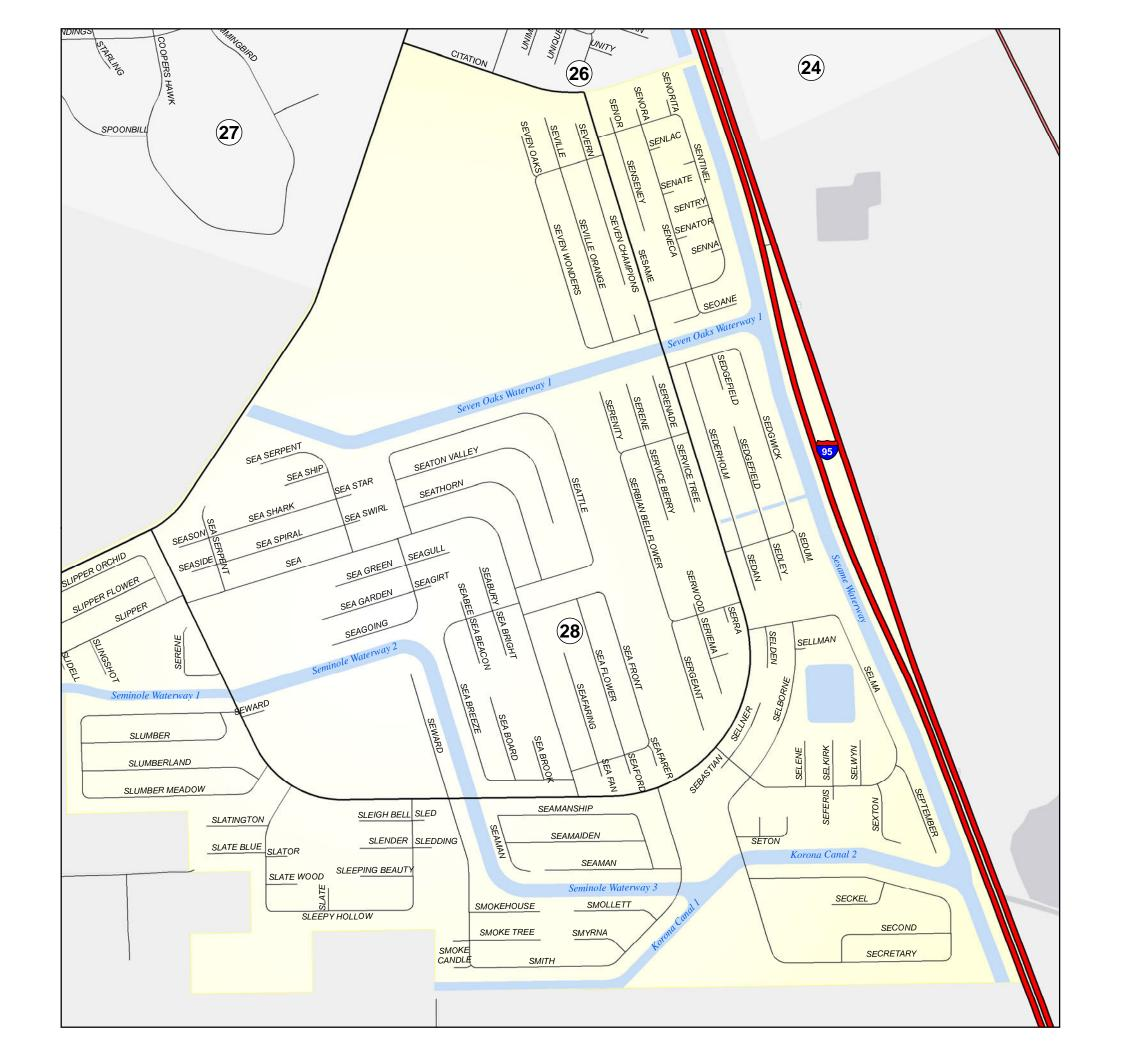


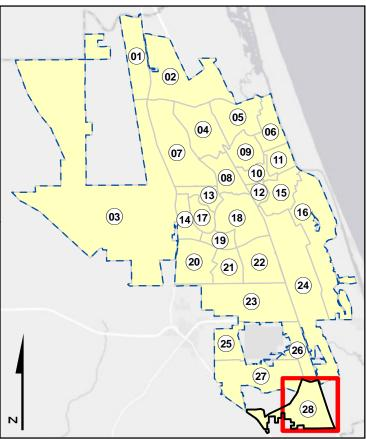


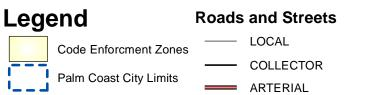


PALM COAST	Print Date
	3/23/2018
Page Number	Page : 56 of 57

ZONE 28, PAGE 1







INSPECTORS

PRINCIPAL ARTERIAL

PALM COAST	Print Date
	3/23/2018
Page Number	Page : 57 of 57

ZONE 28, PAGE 2